Our Big Transport Conversation

Overview

Between November 2023 and early February 2024, we held a significant public consultation looking at 10 policies to deliver a more sustainable future for York's transport. The consultation is now closed. We are now analysing all the on- and off-line responses and will report on our findings; a summary will be presented to the March Council Executive meeting. We're grateful to everyone who took the time to comment, including those we met in schools, libraries, activity sessions, accessibility groups, and at our drop-in events.

Why your views matter

York needs to prepare a new Local Transport Plan by summer 2024. This consultation will help us write that plan and pave the way to work with the new mayor of the incoming York and North Yorkshire Combined Authority. Once our plan is complete, we will then put our case to government and seek funding for the improvements we want to make in the decades to come

We also have a new Council Plan for 2023 to 2027 https://www.york.gov.uk/CouncilPlan (this link opens in a new window), which sets out our vision to make the city of York a healthier, fairer, more affordable, more sustainable and more accessible place, where everyone feels valued, creating more regional opportunities to help today's residents and benefit future generations. Transport has a vital role to play in delivering this vision.

We have also set ambitious targets to tackle climate change, including reducing carbon emissions from transport by 71% and reducing the number of miles travelled by car by 20% by 2030. This will not happen overnight and we know that first, we need to make changes and improvements so that walking, cycling or taking the bus are reliable, practical and attractive options.

The proposals in this consultation have been developed by elected councillors and we are now keen to hear your views. There are ten policy areas which we believe will help us deliver our ambitions for transport:

Accessibility - so that everyone can access the areas and facilities they need and want

Improving walking, wheeling and cycling - so that these become real alternatives to driving a car

Shaping healthy places - offering a range of ways to move around and using the opportunity to provide better places for us to live, work and visit Improving public transport – upgrading and improving our bus and rail services

Safeguarding the environment by cutting carbon, air pollution and noise - meeting climate change targets and improving the health of the city

Create a Movement and Place plan - creating safe, connected transport networks for residents, businesses and visitors

Reduce car dependency- supporting people to change how they travel, and encourage those who can, to reduce their journeys by car

Improving freight and logistics - creating efficient access for businesses while reducing the impact of heavy vehicles

Effective maintenance and enforcement - so that people choosing sustainable travel are safe, and that cycling, walking and wheeling routes are well maintained Monitoring the transport network and financing the changes - to ensure the effectiveness of our policies and attract funding to deliver York's new transport strategy as effectively as possible

Please share your views on these ten themes and tell us what you feel we could do to improve transport into, out of, and all around York.

In our documents you will see the word "wheeling", which is a term used by organisations such as the Department for Transport and Active Travel England, and includes wheelchair users within their definition.

City of York Council recognises that wheelchair users have a unique set of mobility requirements. In using the term 'wheelchair users' in our materials, we are also including other users of wheeled mobility aids. We will therefore make reference to "walking, wheelchair users, wheelers and cyclists".

This consultation is an opportunity for you to share your views on transport in York and that includes a discussion on language and inclusivity, so we welcome your views, which you can send direct to **ourbigconversation@york.gov.uk**.

You can also download an accessible copy of our **draft transport vision**, **objectives and policies document** *<user_uploads/transport-consultation-document-nov22_v2.pdf>* (this link opens in a new window) if you want more information.

Consent

Please read our **privacy notice** https://data.yorkopendata.org/dataset/5ee1e56f-ee30-418c-92fa-1beee0c672cc/resource/ec783bc5-8b3e-4dac-aaca-7b3138c82775/download/2023-08-03-pn-local-transport-strategy-consultation-v0.3.pdf (this link opens in a new window) to find out more about how we protect your personal information.

You can withdraw your consent at any time by contacting ourbigconversation@york.gov.uk.

1 Do you confirm that you have read and understood the privacy notice? You must select 'Yes' in order to take the survey.

(Required) Please select only one item Yes No

Introduction

1 Are you filling in this questionnaire:	
Please select only one item	
For yourself	
For someone else	
For an organisation	
2 What is your name?	
Name	
3 What is your email address?	
Email Control of the	
4 What is your organisation? (If applicable)	
Organisation	\neg
Policy Focus Areas In this survey we will be asking you questions about how you travel and about our ten policy focus areas <user_uploads transport-consultation-document-nov22_1.pdf=""> (this link opens in a new window), which we believe will help us deliver our ambitions for transport in York.</user_uploads>	.v2-
For each policy focus area we ask two sets of questions. The first describes the policy and asks some general questions; the second has more detail and asks que about the policy ideas within the policy.	stions
You can choose to complete only those sections and questions from the survey that you care about, and you can also save your progress and return later to answer questions.	r mor
1 I'd like to go to:	
Please select only one item	
How you travel	
Policy focus area 1: Accessibility	
Policy focus area 2: Improve walking, wheeling and cycling	
Policy focus area 3: Shape Healthy Places	
Policy focus area 4: Improving Public Transport	
Policy focus area 5: Safeguarding our environment by cutting carbon, air pollution and noise	
Policy focus area 6: Manage the road network for Movement and Place	
Policy focus area 7: Reduce car dependency	
Policy focus area 8: Improving freight and logistics	
Policy Focus Area 9: Effective maintenance and enforcement and management of streetworks	
Policy Focus Area 10: Monitoring the transport network and financing the changes	
About you	

How you travel

ial Services (eg, supermarket, Entertainment (eg, cinema, Parks and open space				
al Services (eg, supermarket, Entertainment (eg, cinema, Parks and open spac	ır postcode			
al Services (eg, supermarket, Entertainment (eg, cinema, Parks and open spac				
al Services (eg, supermarket, Entertainment (eg, cinema, Parks and open spac				
al Services (eg, supermarket, Entertainment (eg, cinema, Parks and open spac	Which modes of transport do yo	ou currently use for	each of the	
	following activities?	out currently does for	odon or the	
		Travelling to your usual place of work or study		Parks and open space
	Vheelchair or mobility aid			
	Valk			
	Cycle			
	Bus			
	Rail			
	axi			
	ark & Ride			
	E-scooter or e-bike			
	Notorbike			
	Electric vehicle			
	Petrol, diesel or hybrid vehicle (as a eassenger)			
	Petrol, diesel or hybrid vehicle (as a driver)			
	Other (please specify)			
	lot applicable			
	ou selected 'Other mode', please specify:			
	Motorbike Electric vehicle Petrol, diesel or hybrid vehicle (as a passenger)			
	lot applicable			
	ou selected 'Other mode', please specify:			
	Approximately what percentage	of your journeys ar	re made by car?	
are made by car?	ise select only one item			
are made by car?	0%			
are made by car?				
are made by car?	Less than 20%) 20% to 40%			

E-scooter or e-bike Please select only one item

Please select only one item

Please select only one item

Motorbike

Car

five years?							
Please select only one item							
Much more than before							
Slightly more than before							
About the same amount							
Slightly less than before							
Much less than before							
Oon't know / not applicable							
How often have you used the	nese modes of t	ransport in the	last year'	?			
	Daily	Several times a week	Weekly	Several times a month	Several times a year	Less often	Not used
Wheelchair or mobility aid Please select only one item	0	0	0	0	0	0	0
Walk entire journey Please select only one item	0	0	0	0	0	0	0
Cycle Please select only one item	0	0	\circ	0	0	0	0
Bus							
Please select only one item	O	O	O	\circ	O	O	O
Rail Please select only one item	0	0	0	0	0	0	0
Taxi							
Please select only one item	O	O	\circ	O	\cup	\cup	\cup
Park & Ride Please select only one item	0	0	\circ	0	\circ	0	0

4 To what extent do you expect your car use to change over the next

6 How would you prefer to travel for the following journeys?

	Not applicable	Wheelchair or mobility aid	Walk	Cycle	Bus	Rail	Taxi	Park & Ride	E- scooter or e- bike	Motorbike	Car	From Home / Online / Delivery	Click and Collec
Going to work Please select only one item	0	0	0	0	0	0	0	0	0	0	0	\circ	0
Going to school or college Please select only one item	0	0	0	0	0	0	0	0	0	0	0	0	0
Leisure or entertainment trips Please select only one item	0	0	0	0	0	0	0	0	0	0	0	0	0
Visiting friends or relatives locally Please select only one item	0	0	0	0	0	0	0	0	0	0	0	0	
Visiting friends or relatives longer distance Please select only one item	0	0	0	0	0	0	0	0	0	0	0	0	0
Shopping for small items Please select only one item	0	0	0	0	0	0	0	0	0	0	0	0	0
Shopping for heavy items Please select only one item	0	0	0	0	0	0	0	0	0	0	0	0	0
Going on holiday Please select only one item	0	0	0	0	0	0	0	0	0	0	0	0	0
Other journey (please specify) Please select only one item	0	0	0	0	0	0	0	0	0	0	0	0	
you selected 'Other journey', please	specify:												

7 In general, how well do you feel the following transport systems in York meet your needs?

	Very well	Quite well	Neutral	Not very well	Not at all well	Don't know / Not applicable
Pavements and walking routes Please select only one item	0	0	0	0	0	0
Cycling routes Please select only one item	0	0	0	0	0	0
Bus routes Please select only one item	0	0	0	0	0	0
Rail services Please select only one item	0	0	0	0	0	0
Road networks Please select only one item	0	0	0	0	0	0
Taxis Please select only one item	0	0	0	0	0	0
E-scooter routes Please select only one item	0	0	0	0	0	0
Electric vehicle charging points Please select only one item	0	0	0	0	0	0
Freight Routes Please select only one item	0	0	0	\circ	0	0

8 How serious do you think each of the following problems are in York (part one)?

	Very serious	Fairly serious	Neutral	Not very serious	Not at all serious	Don't know / N applicable
Congestion Please select only one item	0	0	0	0	0	0
Local air pollution from traffic Please select only one item	0	0	0	0	0	0
Noise from traffic Please select only one item	0	0	0	0	0	0
Impact of transport on climate change Please select only one item	0	0	0	0	0	0
Visual quality (spoiling the look of the local area) Please select only one item	0	0	0	0	0	0
Danger from traffic Please select only one item	0	0	0	0	0	0
Concern over personal security Please select only one item	0	0	0	0	0	0
Sharing pavements with other users Please select only one item	0	0	0	0	0	0
Sharing roads with other users Please select only one item	0	0	0	0	0	0
Traffic in residential and shopping streets Please select only one item	0	0	0	0	0	0
Passing vehicles (eg, Lorries and Buses) Please select only one item	0	0	0	0	0	0
Something else (please specify) Please select only one item	0	0	0	0	0	0
ou selected 'Something else', please specify	r:					

9 How serious do you think each of the following problems are in York (part two)?

	Very serious	Fairly serious	Neutral	Not very serious	Not at all serious	Don't know / Not applicable
Feeling restricted by the available transport options (eg, elderly people who don't think they can travel easily) Please select only one item	0	0	0	0	0	0
Negative impact on physical fitness Please select only one item	0	0	0	0	0	0
Difficulty in getting to shops, health or leisure facilities Please select only one item	0	0	0	0	0	0
Feeling cut off from family or friends Please select only one item	0	0	0	0	0	0
Poor access for York's businesses, and restricting economic growth Please select only one item	0	0	0	0	0	0
Poor access to employment, education and training Please select only one item	0	0	0	0	0	0
Something else (please specify) Please select only one item	0	0	0	0	0	0
you selected 'Something else', please specify:						

1	١ (٨/١	مم	rΔ	nΔ	xt?
ΙL	, ,	/ V I	10	ıe	ne	XL!

Please select only one item

Continue to Policy Focus Area 1

Return to the list of Policy Focus Areas

Skip to the 'About you' section and submit

Policy focus area 1: Accessibility

Please note that we are also running a more detailed consultation into restoring Blue Badge access to the footstreets area. To find out more about the separate Blue Badge consultation please visit our current consultations page http://www.york.gov.uk/consultations> (this link opens in a new window).

Vision

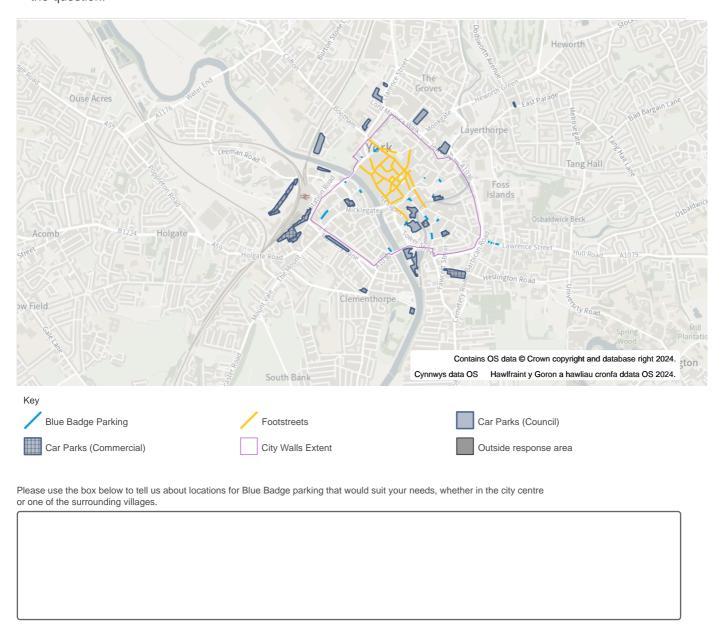
Shape a city that is accessible to everyone – So that everyone, including young people, women, disabled people and anyone with a protected characteristic, is able to access all the facilities which they need, and all areas of the city, and its villages, have accessible, reliable and affordable bus services to key destinations.

1 To what extent to you agree or disagree with this vision?
Please select only one item
O Strongly agree
Agree
Neither agree nor disagree
O Disagree
Strongly disagree
O Don't know
I feel this way because
2 Please tell us about your experience of travelling in and around York.
For example, do you feel safe, and can you go everywhere you want
to go?
3 Where next?
The following pages contain questions about the policy ideas listed below:
1.1 Blue Badge Parking 1.2 Circle Parking
1.2 Cycle Parking1.3 Accessible Design
1.4 Accessible Public Transport
• 1.5 Seating
If you do not want to answer questions about any of these policy ideas you can skip ahead by selecting the relevant option below.
Please select only one item
Continue to policy ideas
Skip to Policy Focus Area 2
Return to the list of Policy Focus Areas
Skip to the 'About you' section and submit
olicy idea 1.1 Blue Badge Parking
, · · ·

Р

To provide Blue Badge parking https://www.york.gov.uk/BlueBadgeParking (this links opens in a new window) spaces near to where people want to go, including the footstreets https://www.york.gov.uk/footstreets (this link opens in a new window), centre of town and across the villages. Our target is to have Blue Badge parking spaces as close as possible to key locations, ideally within 150m (over level surfaces, for example without barriers). See also Policy 1.5 on seating.

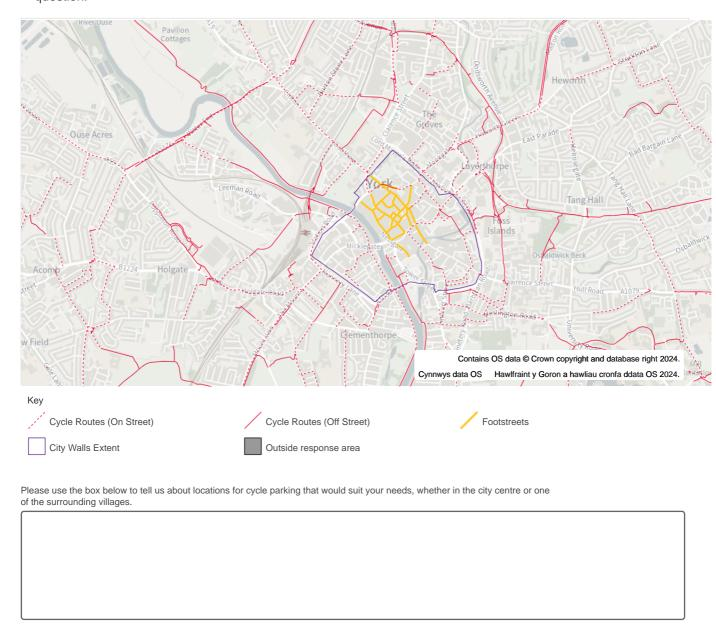
1 Please tell us about locations for Blue Badge parking that would suit your needs, whether in the city centre or one of the surrounding villages. You can do this either on the map or using the text version of the question.



Policy idea 1.2 Cycle Parking

To provide a range of types of cycle parking as close as possible, and ideally with 50m, of places people want to go. This includes the city centre and across villages, plus at employers, leisure sites, training, education etc. In addition, we aim for at least 5% of our cycle parking to be accessible for non-standard cycles including family cargo cycles, trikes, recumbent cycles and cycles with trailers, and for all cycle parking to be accessible for disabled cyclists.

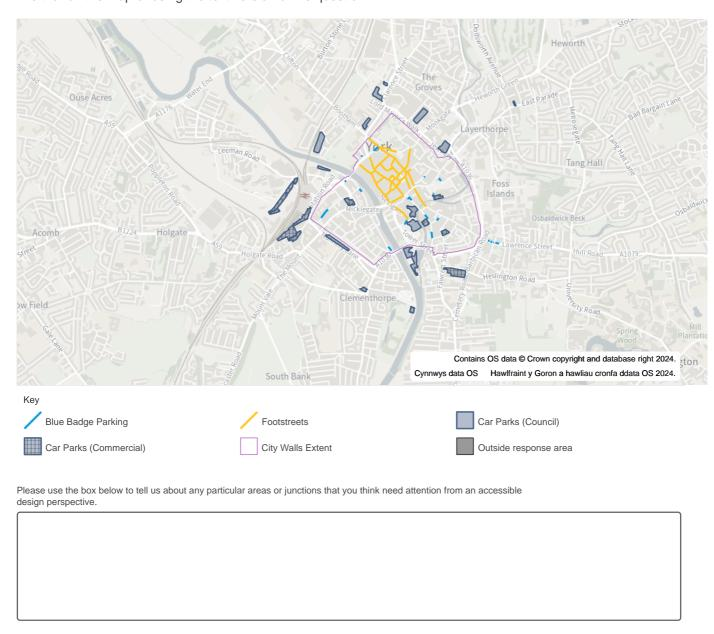
1 Please tell us about locations for cycle parking that would suit your needs, whether in the city centre or one of the surrounding villages. You can do this either on the map or using the text version of the question.



Policy idea 1.3 Accessible Design

Accessible design. Our target is to develop walking, wheeling and cycle networks which are usable by wheelchair users, mobility scooter users, riders of adapted cycles and family/cargo bikes, while ensuring safety for those with sight loss. This will include removing barriers and improving the number and quality of dropped kerbs.

1 Please tell us about any particular areas or junctions that you think need attention from an accessible design perspective. You can do this either on the map or using the text version of the question.



Policy idea 1.4 Accessible Public Transport


To provide accessible public transport. We will work with operators and passengers to improve accessibility of public transport for everyone, and to increase the amount of accessible seating on buses. We will also continue to work with taxi and private hire providers, using licensing policy to increase the number of wheelchair accessible taxis and private hire vehicles in York. We will also continue to improve bus stops and shelters to improve personal security (e.g. by providing adequate lighting levels). We will work with the rail industry to improve the accessibility of York and Poppleton stations, and to make sure that the new Haxby rail station is fully accessible.

1 Do you feel that buses and trains are accessible to you at the moment?
Please select only one item
Yes
○ No
O Don't know
Please tell us why you feel this way
2 When booking a taxi or private hire vehicle for a wheelchair, have you
ever experienced:
Please select all that apply
Problems with vehicle not being available
Problems with location of taxi stands
Problems with seating while waiting for the taxi
Problems with getting information on an accessible service
Something else
Contenting else
If something else, please tell us what sort of issues you experienced
3 What improvements would you like to see made to bus stops?
4 Please tell us about any issues you face using York or Poppleton
railway stations; for example, stairs as a barrier to disabled people or
4 Please tell us about any issues you face using York or Poppleton railway stations; for example, stairs as a barrier to disabled people or those with prams or pushchairs; availability of audio loops.
railway stations; for example, stairs as a barrier to disabled people or
railway stations; for example, stairs as a barrier to disabled people or
railway stations; for example, stairs as a barrier to disabled people or
railway stations; for example, stairs as a barrier to disabled people or
railway stations; for example, stairs as a barrier to disabled people or

Policy idea 1.5 Seating

We will aim to provide seating at 50m intervals within the footstreet area and across villages and the routes to them, to allow people to rest during their journeys.

1 Please tell us where you would like to see more seating. This can be in the city centre or in the surrounding areas and villages. You can do this either on the map or using the text version of the question.



End of policy focus area 1

1 Where next?

You have finished the questions about policy area 1. You can continue answering questions on the next policy area or choose to go somewhere else within the survey.

Please select only one item

Continue to the next Policy Focus Area

Return to the list of Policy Focus Areas

Skip to the 'About you' section and submit

Policy focus area 2: Improve walking, wheeling and cycling

Vision

Improve walking, wheelchair access, wheeling and cycling – So that cycling, walking and wheeling become more attractive and offer better alternatives to the car. Key to this will be creating a continuous network of safe and high-quality cycle, walking and wheeling routes, and giving all active travel users greater priority on roads and at junctions. Effectively integrating new modes like e-bikes into York's transport network will also be important. These changes will achieve a doubling of active travel journeys by 2030.

Combined with our other policies, encouraging more people to walk or cycle, even just once a week, will be an important step in reducing congestion and improving air quality across the city. The immediate effects will be felt by everyone, and the longer-term impacts will include a 20% reduction in the number of cars on the roads. This will lead to cleaner air as well as associated health benefits that come from being more active. There are also financial benefits; it is estimated that increasing cycling and walking could save the NHS billions of pounds on just seven diseases which are linked to inactivity

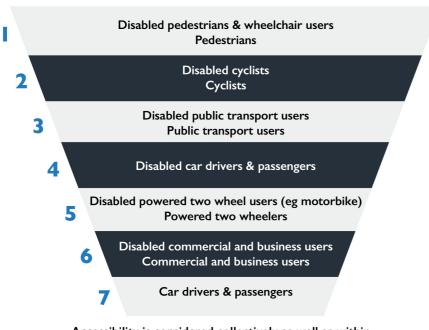
https://www.sciencedirect.com/science/article/abs/pii/S0140673612607661> (this link opens in a new window).

1 To what extent to you agree or disagree with this vision?
Please select only one item
Strongly agree
Agree
Neither agree nor disagree
O Disagree
Strongly disagree
O Don't know
I feel this way because
2 Do you walk, cycle or wheel (for example scooter, wheelchair or mobility aid) as much as you would like to in York?
Please select only one item
Yes
○ No
O Don't know

3 If you answered 'no' above, what prevents you from walking, using a wheelchair, wheeling or cycling more often?	
Please select all that apply	
Need to carry items for work	
I don't feel safe	
There aren't enough tactile pavements or aids to help me as a disabled person	
There's no suitable cycle route	
There's no suitable cycle parking	
There aren't enough places for me to cross the road safely	
There is a crossing but vehicles don't stop or travel too fast	
Where I'm going is too far to walk or cycle	
Cost of items like a bike lock	
l'm making multiple stops (eg, school run, then home, then dentist, then home)	
I don't have time; it's quicker by car	
Pavement parking by cars means I can't safely use pavements	
Other	
If you selected 'Other', please specify:	
If you selected 'Other', please specify:	
If you selected 'Other', please specify: 4 Where next?	
 4 Where next? The following pages contain questions about the policy ideas listed below: 2.1 Transport User Hierarchy 	
 4 Where next? The following pages contain questions about the policy ideas listed below: 2.1 Transport User Hierarchy 2.2 Walking and Wheeling Network 	
 4 Where next? The following pages contain questions about the policy ideas listed below: 2.1 Transport User Hierarchy 	
 4 Where next? The following pages contain questions about the policy ideas listed below: 2.1 Transport User Hierarchy 2.2 Walking and Wheeling Network 2.3 Pedestrian Crossings 	
 4 Where next? The following pages contain questions about the policy ideas listed below: 2.1 Transport User Hierarchy 2.2 Walking and Wheeling Network 2.3 Pedestrian Crossings 2.4 Footstreets Condition 2.5 Cycle Network 2.6 Cycling Facilities 	
4 Where next? The following pages contain questions about the policy ideas listed below: • 2.1 Transport User Hierarchy • 2.2 Walking and Wheeling Network • 2.3 Pedestrian Crossings • 2.4 Footstreets Condition • 2.5 Cycle Network • 2.6 Cycling Facilities • 2.7 Community Support	
4 Where next? The following pages contain questions about the policy ideas listed below: • 2.1 Transport User Hierarchy • 2.2 Walking and Wheeling Network • 2.3 Pedestrian Crossings • 2.4 Footstreets Condition • 2.5 Cycle Network • 2.6 Cycling Facilities • 2.7 Community Support • 2.8 E-Bikes	
4 Where next? The following pages contain questions about the policy ideas listed below: • 2.1 Transport User Hierarchy • 2.2 Walking and Wheeling Network • 2.3 Pedestrian Crossings • 2.4 Footstreets Condition • 2.5 Cycle Network • 2.6 Cycling Facilities • 2.7 Community Support	
4 Where next? The following pages contain questions about the policy ideas listed below: • 2.1 Transport User Hierarchy • 2.2 Walking and Wheeling Network • 2.3 Pedestrian Crossings • 2.4 Footstreets Condition • 2.5 Cycle Network • 2.6 Cycling Facilities • 2.7 Community Support • 2.8 E-Bikes	
4 Where next? The following pages contain questions about the policy ideas listed below: • 2.1 Transport User Hierarchy • 2.2 Walking and Wheeling Network • 2.3 Pedestrian Crossings • 2.4 Footstreets Condition • 2.5 Cycle Network • 2.6 Cycling Facilities • 2.7 Community Support • 2.8 E-Bikes If you do not want to answer questions about any of these policy ideas you can skip ahead by selecting the relevant option below.	
4 Where next? The following pages contain questions about the policy ideas listed below: • 2.1 Transport User Hierarchy • 2.2 Walking and Wheeling Network • 2.3 Pedestrian Crossings • 2.4 Footstreets Condition • 2.5 Cycle Network • 2.6 Cycling Facilities • 2.7 Community Support • 2.8 E-Bikes If you do not want to answer questions about any of these policy ideas you can skip ahead by selecting the relevant option below.	
4 Where next? The following pages contain questions about the policy ideas listed below: • 2.1 Transport User Hierarchy • 2.2 Walking and Wheeling Network • 2.3 Pedestrian Crossings • 2.4 Footstreets Condition • 2.5 Cycle Network • 2.6 Cycling Facilities • 2.7 Community Support • 2.8 E-Bikes If you do not want to answer questions about any of these policy ideas you can skip ahead by selecting the relevant option below. Please select only one item Continue to policy ideas	
4 Where next? The following pages contain questions about the policy ideas listed below: • 2.1 Transport User Hierarchy • 2.2 Walking and Wheeling Network • 2.3 Pedestrian Crossings • 2.4 Footstreets Condition • 2.5 Cycle Network • 2.6 Cycling Facilities • 2.7 Community Support • 2.8 E-Bikes If you do not want to answer questions about any of these policy ideas you can skip ahead by selecting the relevant option below. Please select only one item Continue to policy ideas Skip to Policy Focus Area 3	

Policy idea 2.1 Transport User Hierarchy

To make sure that York's Transport User Hierarchy, first adopted in 1989, is used in all project designs, policy decisions and funding allocations. Accessibility will be considered collectively as per policy focus area 1, as well as within and at the top of each mode of the hierarchy. At the top of each mode are people walking, followed by cycling and public transport passengers, then car drivers.



Accessibility is considered collectively as well as within and at the top of each mode of the hierarchy

York's Transport User Hierarchy (Text format)

Disabled pedestrians and wheelchair users

Pedestrians

Disabled cyclists

Cyclists

Disabled public transport users

Public transport users

Disabled car drivers and passengers

Disabled powered two wheel users (eg motorbike)

Powered two wheelers

Disabled commercial and business users

Commercial and business users

Car drivers and passengers

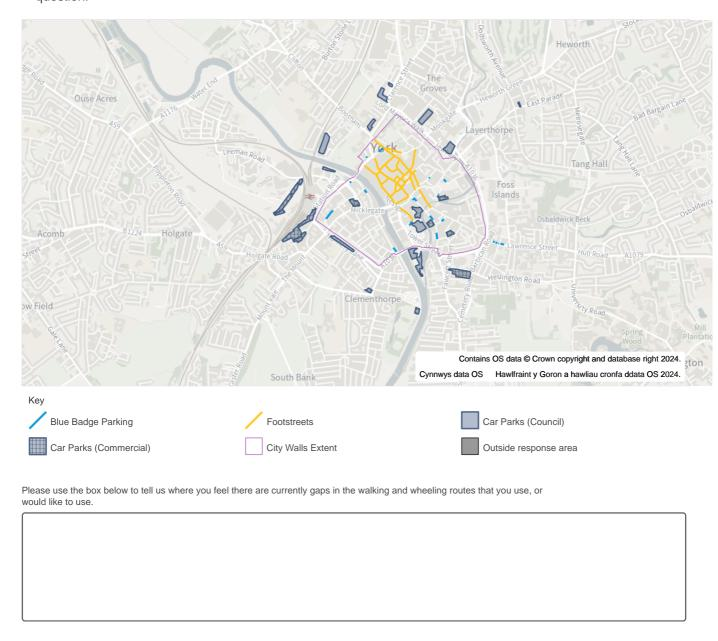
Accessibility is considered collectively as well as within and at the top of each mode of the hierarchy.

1 To what extent do you agree or disagree with the Transport User Hierarchy?
Please select only one item
Strongly agree
Agree
Neither agree nor disagree
O Disagree
Strongly disagree
If you disagree with the hierarchy, or have concerns about it, please explain why:

Policy idea 2.2 Walking and Wheeling Network

To work with partners including the disabled community, property developers, employers and environmental groups, to create a network where walking and wheeling have priority. This network will offer safe, high quality continuous routes to the city centre, across ages, schools, colleges and places of employment. Our ambition is for this network, once complete, to join up the whole city.

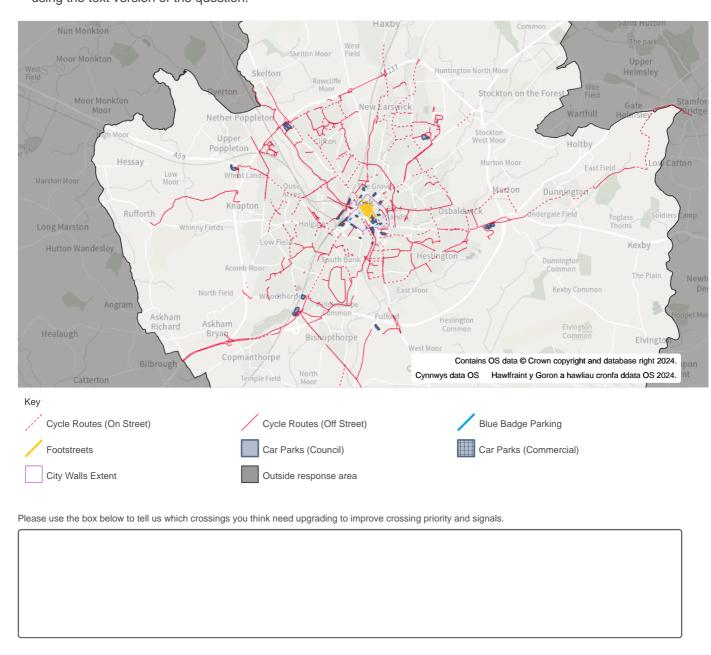
1 Please tell us where you feel there are currently gaps in the walking and wheeling or wheelchair routes that you use, or would like to use. You can do this either on the map or using the text version of the question.



Policy idea 2.3 Pedestrian Crossings (Priority)

To develop a programme of upgrades to walking, wheeling, wheelchair user and cycle crossings on all parts of the priority network. This will include greater priority and reduced delay at crossings with signals; countdown signals at major crossings; priority at crossings of side roads (including providing either dropped kerbs or tables to allow level crossing); removal of barriers and guardrails, and significantly improved pavement maintenance. At first, we will improve crossings at all junctions on the inner ring road, other routes in the heart of the city centre (e.g. Piccadilly, Rougier Street, Tower Street) and in the district centres.

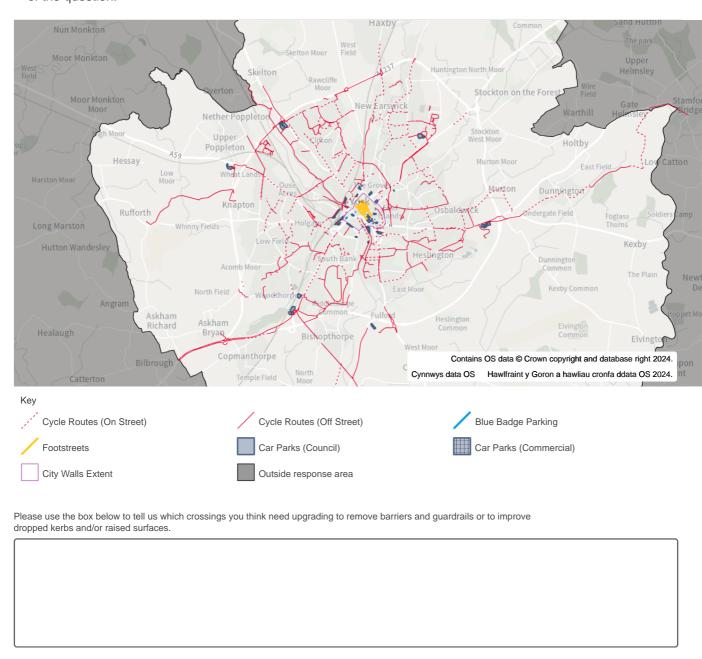
1 Please tell us which crossings you think need upgrading to improve crossing priority and signals. You can do this either on the map or using the text version of the question.



Policy idea 2.3 Pedestrian Crossings (Barriers)

To develop a programme of upgrades to walking, wheeling and cycle crossings on all parts of the priority network. This will include greater priority and reduced delay at crossings with signals; countdown signals at major crossings; priority at crossings of side roads (including providing either dropped kerbs or tables to allow level crossing); removal of barriers and guardrails, and significantly improved pavement maintenance. At first, we will improve crossings at all junctions on the inner ring road, other routes in the heart of the city centre (e.g. Piccadilly, Rougier Street, Tower Street) and in the district centres.

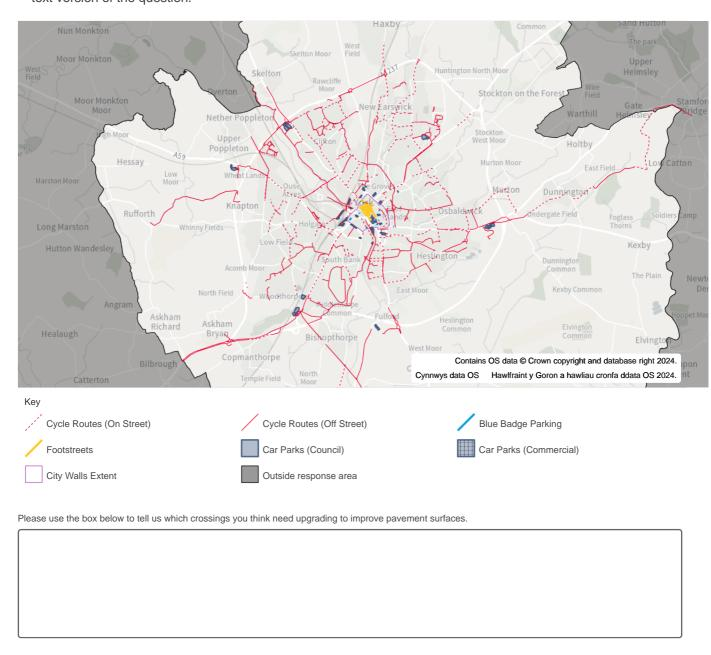
1 Please tell us which crossings you think need upgrading to remove barriers and guardrails or to improve dropped kerbs and/or raised surfaces. You can do this either on the map or using the text version of the question.



Policy idea 2.3 Pedestrian Crossings (Condition)

To develop a programme of upgrades to walking, wheeling and cycle crossings on all parts of the priority network. This will include greater priority and reduced delay at crossings with signals; countdown signals at major crossings; priority at crossings of side roads (including providing either dropped kerbs or tables to allow level crossing); removal of barriers and guardrails, and significantly improved pavement maintenance. At first, we will improve crossings at all junctions on the inner ring road, other routes in the heart of the city centre (e.g. Piccadilly, Rougier Street, Tower Street) and in the district centres.

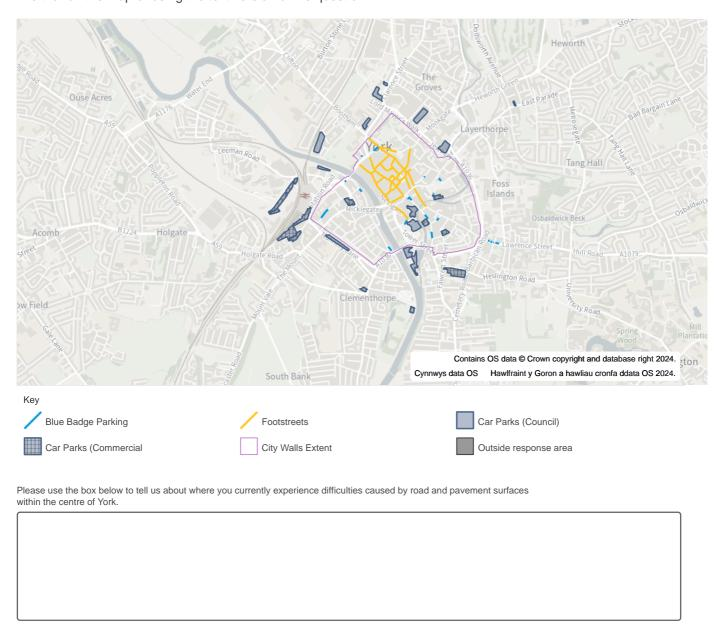
1 Please tell us which crossings you think need upgrading to improve pavement surfaces. You can do this either on the map or using the text version of the question.



Policy idea 2.4 Footstreets Condition

To seek funding to comprehensively upgrade the city centre **footstreets area** https://www.york.gov.uk/footstreets> (this link opens in a new window) to provide continuous level surfaces, clearly marked to show where vehicles are and are not permitted. Narrow, uneven, poorly drained or sloping pavements will be rebuilt.

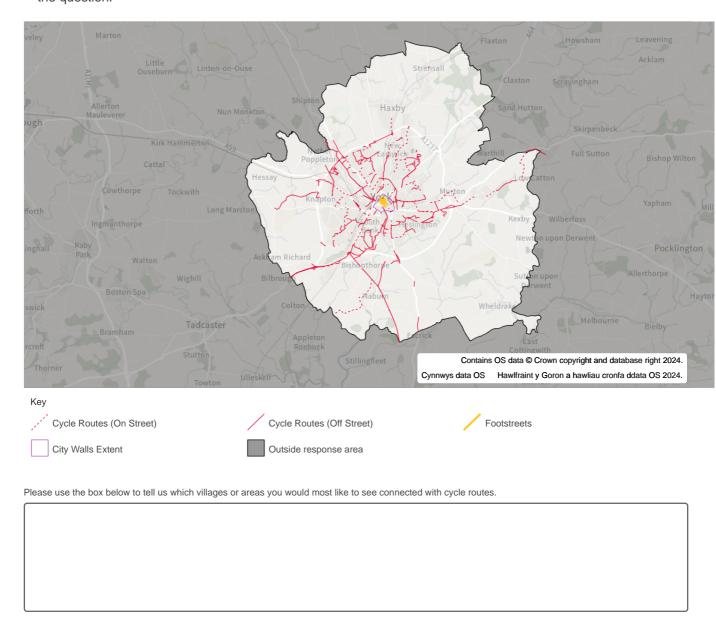
1 Please tell us where you currently experience difficulties caused by road and pavement surfaces within the centre of York. You can do this either on the map or using the text version of the question.



Policy idea 2.5 Cycle Network

To work with partners including the disabled community, cycling and environmental groups, developers and employers to create a well-connected cycling network. Our ambition is for this network to be comprehensive and joined up, and offering routes to and through the city centre, and to district and village centres, and schools, colleges, places of employment and other places where people want to go.

1 Thinking about journeys between villages or parts of outer York which don't involve you going into the centre of town, please tell us which villages or areas you would most like to see connected with cycle routes. You can do this either on the map or using the text version of the question.



Policy idea 2.6 Cycling Facilities

To upgrade cycling facilities on all parts of the priority cycle network, to include continuous cycle lanes, segregated where appropriate; priority at traffic signals; make roundabouts safer for cyclists, and regular maintenance to make sure that surfaces, signs and markings are safe. The first step in this process will be to draw up our 'Movement and Place plan' (see policy idea 6.1) and seek funding to upgrade key missing links and problems on cycle routes, with the aim of creating a connected network.

	1	2	3	4	5	6	
Continuous cycle lanes Please select only one item	0	0	0	0	0	0	
Segregated cycle lanes, where vehicles are prevented from using the space Please select only one item	0	0	0	0	0	0	
Cycle priority at traffic signals Please select only one item	0	0	0	0	0	0	
Safer provision at roundabouts Please select only one item	0	0	0	0	0	0	
Regular maintenance of all surfaces, including signs and painted markings Please select only one item	0	0	0	0	0	0	
Increased levels of cycle parking available Please select only one item	0	0	0	0	0	0	
Something else Please select only one item	\bigcirc	0	0	\circ	\circ	0	
y idea 2.7 Community Support To offer community support. We recognise that							
y idea 2.7 Community Support	confidence) an	d work with thes	e communities to	make sure that	everyone has eq	gual access to wa	alk, wh
barriers (such as lack of cycle parking, lack of	confidence) and include audits USEful? e city and courty centre and venemes for starteone h suit your bike	nd work with thes for disabled peo intryside, with a ra illages ting to walk more	e communities to ple in assessme ange of distances	make sure that ints of existing fa	everyone has eq	gual access to wa	alk, whe
y idea 2.7 Community Support To offer community support. We recognise that barriers (such as lack of cycle parking, lack of and cycle. We will assess the existing facilities What support would you find most base select all that apply Suggestions of interesting routes to walk in the Wider pavements to improve walking in the cit Finding out about walking groups or buddy soll Buddy cycle training, where you ride with som Help identifying places to park your bike, which Help getting children into cycling Help with bike maintenance and mechanical soll Help getting a lock or bike helmet Something else	confidence) and include audits USEful? e city and courty centre and venemes for starteone h suit your bike	nd work with thes for disabled peo intryside, with a ra illages ting to walk more	e communities to ple in assessme ange of distances	make sure that ints of existing fa	everyone has eq	gual access to wa	alk, whe

Ρ

To support the development and use of e-bikes, and where appropriate, expand micro-mobility options such as e-scooters to complement other modes of transport.

1 To what extent do you believe that e-bikes are an important mobility
option for travel in York?
Please select only one item
Strongly agree
O Agree
Neither agree nor disagree
O Disagree
Strongly disagree
I feel this way because
End of policy focus area 2
1 Where next?
You have finished the questions about policy area 2. You can continue answering questions on the next policy area or choose to go somewhere else within the
survey.
Please select only one item
Continue to the next Policy Focus Area
Return to the list of Policy Focus Areas
Skip to the 'About you' section and submit
Policy focus area 3: Shape Healthy Places
/ision
To encourage physical activity by ensuring that all communities in York are inclusive, feel safe and offer all the facilities which people need on a daily basis within easy reach whether walking, wheeling, using a wheelchair, cycling or travelling by public transport. We will improve district centres so that people can meet more of their shopping, work and leisure needs locally, without having to travel by car. We will improve streets and spaces in York to help us adapt to future climate change and for the benefits of all users, including people who have limited mobility, hearing or sight loss. We will focus on planting, lighting, surfaces and the quality and feel of streets and spaces in York. We will improve broadband connectivity to enable people to work, study and shop from home.
4. To subject a standard service and a subject of the delication of the subject o
1 To what extent to you agree or disagree with this vision?
Please select only one item
Strongly agree
O Agree
Neither agree nor disagree
() Disagree
Strongly disagree
Strongly disagree
Strongly disagree Don't know

2 Is there a city comparable to York you feel 'does it better', in terms of offering and delivering transport?										
One city that does transport better than York is										
3 What are your priorities for making York and its villages an inclusive, safe and healthy place to live? Please rank from 1 to 10, with 1 being your highest priority.										
Ensuring and protecting key services such as GPs, post offices, shops at district centres (Haxby and Acomb in particular) Please select only one item	1		3	4	5	6	7	8	9	10
Improving facilities and access for wheelchair users Please select only one item	0	0	0	0	0	0	0	0	0	0
Improving street lighting Please select only one item	0	0	0	\circ	0	0	\circ	0	0	0
Improved cycle routes and parking Please select only one item	0	0	0	\circ	\circ	\circ	0	\circ	0	0
Improved walking routes and pavement surfaces Please select only one item	0	0	0	0	0	0	0	0	0	0
More trees and planting Please select only one item	0	0	0	0	0	0	0	0	0	0

If you selected 'something else', please specify:

Removing on-street car parking Please select only one item

Please select only one item

Please select only one item

Introducing more residents' parking zones

More safe routes to schools and colleges

Something else (please specify) Please select only one item

4 Where next?
The following pages contain questions about the policy ideas listed below:
3.1 Access to Key Facilities
3.2 Neighbourhood Hubs
3.3 Planning Policy 3.4 Healthy Streets
3.5 Safe Streets
3.6 Road Safety
3.7 Health Impact Assessments 3.8 'Decide and Provide' Approach
If you do not want to answer questions about any of these policy ideas you can skip ahead by selecting the relevant option below.
Please select only one item
Continue to policy ideas
Skip to Policy Focus Area 4
Return to the list of Policy Focus Areas
Skip to the 'About you' section and submit
Policy idea 3.1 Access to Key Facilities
To review each area of York, including all villages and district centres, and aim to make sure that they have all key facilities within walking, wheelchair,
wheeling or cycling distance. Part of this review would include designing public transport routes offering access to facilities if longer journeys are required.
Something that works well is / I would like to see
2 What doesn't work well in your local community?
Please select all that apply
There aren't enough shops or services where I live
The streetscape is untidy
Traffic is intrusive and makes me less likely to walk or cycle
There isn't enough lighting to make me feel safe
There's litter and rubbish around
Something else
If you selected 'something else', please specify:

Policy idea 3.2 Neighbourhood Hubs

To explore how we can provide each village or district centre with a communications, mobility and delivery hub for parcels. These hubs could also include facilities such as toilets, safe cycle storage, pushchair, mobility scooter and cycle hire and repair workshops.

1 Would you find it useful if deliveries were taken to a central point, for you to collect yourself?
Please select only one item
○ Yes
Sometimes
○ No
2 Would you use a hub which offers toilets, cycle, pushchair, mobility
scooter and wheelchair hire, as well as repair workshops?
Please select only one item
○ No
O Don't know
I feel this way because
Policy idea 3.3 Planning Policy
To adopt the principles in policy ideas 3.1 and 3.2 for all new developments, including all strategic sites in the Local Plan. We will produce a Supplementary Planning Document on Sustainable Transport to clearly set out our requirements, and those covered in other Policy Focus Areas.
More information on the Local Plan and Supplementary Planning Documents
The 'Local Plan https://www.york.gov.uk/CurrentLocalPlan (this link opens in a new window):
is a city wide plan which helps with development control in York
sets out opportunities and policies for building and development (including new homes and businesses) describes what will or will not be permitted, and where
Supplementary Planning Documents https://www.york.gov.uk/planning-advice-guidance/supplementary-planning-documents (this link opens in a new window)
provide more detailed advice or guidance on the policies in the Local Plan.
1 Do you support City of York Council producing a Supplementary Planning Document to maximise sustainable travel options for all new
housing developments and strategic sites?
Please select only one item
○ Yes
Maybe Maybe
○ No
O Don't know
I feel this way because

Policy idea 3.4 Healthy Streets

To use a 'Healthy Streets' approach https://www.healthystreets.com (this link opens in a new window) to creating high quality public spaces and encourage walking, wheeling and cycling. To do this, we will apply relevant guidance into our decision making.

1 Do you support City of York Council applying the 'Healthy Streets' approach?
Please select only one item
Yes
Maybe
○ No
O Don't know
I feel this way because
Policy idea 3.5 Safe Streets
To provide safe streets. We will look at how traffic measures such as 'Home Zones
https://www.ciht.org.uk/media/8060/home_zone_residential_areas.pdf (this link opens in a new window) could create safe streets for wheelchair users,
walking and cycling. The Local Cycling and Walking Infrastructure Plan, safety audits and resident consultation will help us identify the streets and
communities that need intervention. We will encourage new developments to include safe streets from the start of any project design and reflect these safe streets in the wider Movement and Place Plan.
More information on the Local Cycling and Walking Infrastructure Plan
Local Cycling and Walking Infrastructure Plans (LCWIP) set out a strategic approach to investment for cycling and walking, with the aim of normalising active travel as a
transport mode. The primary outputs from an LCWIP are Strategic Cycling and Walking Networks and a prioritised list of schemes which are then used to shape future bid for funding to Active Travel England or the Department for Transport.
The answers in this section will help inform our draft LCWIP.
1 To what extent do you support or oppose the development of Home
Zones in York?
Please select only one item
O Strongly support
Support
Neither support nor oppose
Oppose
Strongly oppose
I feel this way because

	/hat would you find useful in these Home Zones?
	select all that apply
\equiv	Public-access electric vehicle charging points
\sqcup	Secure and/or covered cycle storage
\sqcup	Regular cycle parking (eg, Sheffield stands)
	Trees and planting
\Box	Reduced amount of on-street car parking
	Children's play facilities
	20mph speed limits
	Something else
Ш	Contracting else
	selected 'something else', please specify:
If you	
If you	selected 'something else', please specify: dea 3.6 Road Safety
If you	selected 'something else', please specify:
icy i	selected 'something else', please specify: dea 3.6 Road Safety To seek to eliminate all fatalities and serious injuries on York's roads. Sometimes called a 'Vision Zero' approach <a how-we-nelp="" href="https://www.brake.org.uk/how-we-nelp/national-campaigns/the-change-we-want/vision-rero#:~:text=A%20Vision%20Zero%2C%20or%20Safe,%2C%20disease%2C%20unhappiness%20and%20inequality>" https:="" national-campaigns="" the-change-we-want="" vision-rero#:~:text="A%20Vision%20Zero%2C%20or%20Safe,%2C%20disease%2C%20unhappiness%20and%20inequality" www.brake.org.uk="">"https://www.brake.org.uk/how-we-nelp/national-campaigns/the-change-we-want/vision-rero#:~:text=A%20Vision%20Zero%2C%20or%20Safe,%2C%20disease%2C%20unhappiness%20and%20inequality>"https://www.brake.org.uk/how-we-nelp/national-campaigns/the-change-we-want/vision-rero#:~:text=A%20Vision%20Zero%2C%20or%20Safe,%2C%20disease%2C%20unhappiness%20and%20inequality>"https://www.brake.org.uk/how-we-nelp/national-campaigns/the-change-we-want/vision-rero#:~:text=A%20Vision%20Zero%2C%20or%20Safe,%2C%20disease%2C%20unhappiness%20and%20inequality>"https://www.brake.org.uk/how-we-nelp/national-campaigns/the-change-we-want/vision-rero#:~:text=A%20Vision%20Zero%2C%20or%20Safe,%2C%20disease%2C%20unhappiness%20and%20inequality>"https://www.brake.org.uk/how-we-nelp/national-campaigns/the-change-we-want/vision-rero#:~:text=A%20Vision%20Zero%2C%20or%20Safe,%2C%20disease%2C%20unhappiness%20and%20inequality>"https://www.brake.org.uk/how-we-nelp/national-campaigns/the-change-we-want/vision-rero#">https://www.brake.org.uk/how-we-nelp/national-campaigns/the-change-we-want/vision-rero#">https://www.brake.org.uk/how-we-nelp/national-campaigns/the-change-we-want/vision-rero#">https://www.brake.org.uk/how-we-nelp/national-campaigns/the-change-we-we-want/vision-rero#">https://www.brake.org.uk/how-we-nelp/national-campaigns/the-change-we-we-want/vision-rerow-we-we-want/vision-rerow-we-we-want/vision-rerow-we-we-we-want/vision-rerow-we-we-want/vision-rerow-we-we-we-we-we-we-we-we-we-we-we-we-we
icy i	selected 'something else', please specify: dea 3.6 Road Safety To seek to eliminate all fatalities and serious injuries on York's roads. Sometimes called a 'Vision Zero' approach https://www.brake.org.uk/how-we-nelp/national-campaigns/the-change-we-want/vision-tero#:~:text=A%20Vision%20Zero%2C%20or%20Safe,%2C%20disease%2C%20unhappiness%20and%20inequality> (this link opens in a new window) is means using new technology, encouraging behaviour change, increasing enforcement and use of legislation. We will work with partners, such as N
licy i	selected 'something else', please specify: dea 3.6 Road Safety To seek to eliminate all fatalities and serious injuries on York's roads. Sometimes called a 'Vision Zero' approach <a how-we-nelp="" href="https://www.brake.org.uk/how-we-nelp/national-campaigns/the-change-we-want/vision-rero#:~:text=A%20Vision%20Zero%2C%20or%20Safe,%2C%20disease%2C%20unhappiness%20and%20inequality>" https:="" national-campaigns="" the-change-we-want="" vision-rero#:~:text="A%20Vision%20Zero%2C%20or%20Safe,%2C%20disease%2C%20unhappiness%20and%20inequality" www.brake.org.uk="">"https://www.brake.org.uk/how-we-nelp/national-campaigns/the-change-we-want/vision-rero#:~:text=A%20Vision%20Zero%2C%20or%20Safe,%2C%20disease%2C%20unhappiness%20and%20inequality>"https://www.brake.org.uk/how-we-nelp/national-campaigns/the-change-we-want/vision-rero#:~:text=A%20Vision%20Zero%2C%20or%20Safe,%2C%20disease%2C%20unhappiness%20and%20inequality>"https://www.brake.org.uk/how-we-nelp/national-campaigns/the-change-we-want/vision-rero#:~:text=A%20Vision%20Zero%2C%20or%20Safe,%2C%20disease%2C%20unhappiness%20and%20inequality>"https://www.brake.org.uk/how-we-nelp/national-campaigns/the-change-we-want/vision-rero#:~:text=A%20Vision%20Zero%2C%20or%20Safe,%2C%20disease%2C%20unhappiness%20and%20inequality>"https://www.brake.org.uk/how-we-nelp/national-campaigns/the-change-we-want/vision-rero#:~:text=A%20Vision%20Zero%2C%20or%20Safe,%2C%20disease%2C%20unhappiness%20and%20inequality>"https://www.brake.org.uk/how-we-nelp/national-campaigns/the-change-we-want/vision-rero#">https://www.brake.org.uk/how-we-nelp/national-campaigns/the-change-we-want/vision-rero#">https://www.brake.org.uk/how-we-nelp/national-campaigns/the-change-we-want/vision-rero#">https://www.brake.org.uk/how-we-nelp/national-campaigns/the-change-we-we-want/vision-rero#">https://www.brake.org.uk/how-we-nelp/national-campaigns/the-change-we-we-want/vision-rerow-we-we-want/vision-rerow-we-we-want/vision-rerow-we-we-we-want/vision-rerow-we-we-want/vision-rerow-we-we-we-we-we-we-we-we-we-we-we-we-we
icy	selected 'something else', please specify: dea 3.6 Road Safety To seek to eliminate all fatalities and serious injuries on York's roads. Sometimes called a 'Vision Zero' approach https://www.brake.org.uk/how-we-nelp/national-campaigns/the-change-we-want/vision-tero#:~:text=A%20Vision%20Zero%2C%20or%20Safe,%2C%20disease%2C%20unhappiness%20and%20inequality> (this link opens in a new window) in the proposition of the proposition o
licy i	selected 'something else', please specify: dea 3.6 Road Safety To seek to eliminate all fatalities and serious injuries on York's roads. Sometimes called a 'Vision Zero' approach <a how-we-nelp="" href="https://www.brake.org.uk/how-we-nelp/national-campaigns/the-change-we-want/vision-tero#:~:text=A%20Vision%20Zero%2C%20or%20Safe,%2C%20disease%2C%20unhappiness%20and%20inequality> (this link opens in a new window) his means using new technology, encouraging behaviour change, increasing enforcement and use of legislation. We will work with partners, such as Norkshire Police, and stakeholders to use the appropriate and proportionate tools available to reach this goal. That areas of road safety concern you the most?</th></tr><tr><td>licy i</td><td>selected 'something else', please specify: dea 3.6 Road Safety To seek to eliminate all fatalities and serious injuries on York's roads. Sometimes called a 'Vision Zero' approach (this link opens in a new window his means using new technology, encouraging behaviour change, increasing enforcement and use of legislation. We will work with partners, such as Norkshire Police, and stakeholders to use the appropriate and proportionate tools available to reach this goal. That areas of road safety concern you the most? **select all that apply**
icy i	selected 'something else', please specify: dea 3.6 Road Safety To seek to eliminate all fatalities and serious injuries on York's roads. Sometimes called a 'Vision Zero' approach <a how-we-telp="" href="https://www.brake.org.uk/how-we-pelp/national-campaigns/the-change-we-want/vision-teroft:text=A%20Vision%20Zero%20Zero%20Zefo,%20Zefo,%20Zdisease%2C%20unhappiness%20and%20inequality> (this link opens in a new window his means using new technology, encouraging behaviour change, increasing enforcement and use of legislation. We will work with partners, such as Norkshire Police, and stakeholders to use the appropriate and proportionate tools available to reach this goal. That areas of road safety concern you the most? Select all that apply Speed of traffic</td></tr><tr><td>icy i</td><td>selected 'something else', please specify: dea 3.6 Road Safety To seek to eliminate all fatalities and serious injuries on York's roads. Sometimes called a 'Vision Zero' approach (this link opens in a new window his means using new technology, encouraging behaviour change, increasing enforcement and use of legislation. We will work with partners, such as Norkshire Police, and stakeholders to use the appropriate and proportionate tools available to reach this goal. In that areas of road safety concern you the most? Select all that apply Speed of traffic Lack of crossing points
icy i	selected 'something else', please specify: dea 3.6 Road Safety To seek to eliminate all fatalities and serious injuries on York's roads. Sometimes called a 'Vision Zero' approach <a how-we-lep="" href="https://www.brake.org.uk/how-we-nelp/national-campaigns/the-change-we-want/vision-teroft:-:text=A%20Vision%20Zero%20Xe0%20Safe,%2C%20disease%2C%20unhappiness%20and%20inequality> (this link opens in a new winds this means using new technology, encouraging behaviour change, increasing enforcement and use of legislation. We will work with partners, such as heart of the properties and proportionate tools available to reach this goal. In at areas of road safety concern you the most? Select all that apply Speed of traffic Lack of crossing points Visibility and lines of sight</td></tr><tr><td>If you</td><td>selected 'something else', please specify: dea 3.6 Road Safety To seek to eliminate all fatalities and serious injuries on York's roads. Sometimes called a 'Vision Zero' approach (this link opens in a new winds its means using new technology, encouraging behaviour change, increasing enforcement and use of legislation. We will work with partners, such as horkshire Police, and stakeholders to use the appropriate and proportionate tools available to reach this goal. That areas of road safety concern you the most? **select all that apply** Speed of traffic Lack of crossing points Visibility and lines of sight Poor quality of road and pavement surfaces
If you like you have a second of the second	selected 'something else', please specify: dea 3.6 Road Safety To seek to eliminate all fatalities and serious injuries on York's roads. Sometimes called a 'Vision Zero' approach <a how-we-lep="" href="https://www.brake.org.uk/how-we-nelp/national-campaigns/the-change-we-want/vision-realp/national-campaigns/the-change-we-want/vision-realp/national-campaigns/the-change-we-want/vision-realp/national-campaigns/the-change-we-want/vision-real-real-real-real-real-real-real-real</td></tr><tr><td>If you like you have a second of the second</td><td>selected 'something else', please specify: dea 3.6 Road Safety To seek to eliminate all fatalities and serious injuries on York's roads. Sometimes called a 'Vision Zero' approach (this link opens in a new windth is means using new technology, encouraging behaviour change, increasing enforcement and use of legislation. We will work with partners, such as Norkshire Police, and stakeholders to use the appropriate and proportionate tools available to reach this goal. That areas of road safety concern you the most? **select all that apply** Speed of traffic Lack of crossing points Visibility and lines of sight Poor quality of road and pavement surfaces

Policy idea 3.7 Health Impact Assessments

To require larger scale transport schemes and infrastructure projects to complete **Health Impact Assessments** https://www.who.int/health-topics/health-impact-assessment#tab=tab_1 (this link opens in a new window), to ensure health benefits of their schemes are considered and maximised.

1 Do you agree with Health Impact Assessments being required for all larger scale infrastructure projects?
Please select only one item
○ Yes
Maybe
○ No
ODon't know
I feel this way because
Policy idea 3.8 'Decide and Provide' Approach
Our approach to transport planning for the future will use the 'Decide and Provide' approach. By this, we mean setting out what we want to achieve,
assessing what travel needs that will generate, and providing the infrastructure needed to help us achieve our goals. This will help maximise sustainable
transport options for all new housing developments and strategic sites.
1 To what extent do you agree or disagree with the 'Decide and Provide'
approach?
Please select only one item
O Strongly agree
Agree
Neither agree nor disagree
Disagree
Strongly disagree
O Don't know
I feel this way because
End of policy feaus area 2
End of policy focus area 3
1 Where next?
You have finished the questions about policy area 3. You can continue answering questions on the next policy area or choose to go somewhere else within the
survey.
Please select only one item
Continue to the next Policy Focus Area
Return to the list of Policy Focus Areas
Skip to the 'About you' section and submit

Policy focus area 4: Improving Public Transport

Vision

So that all areas of the city have good and reliable public transport access. Key to this will be extending the bus network, ensuring effective and reliable early and late services when people need them, and upgrading high frequency bus services – in some cases into bus rapid transit services or possibly light rail transit systems. We will also work to upgrade heavy rail services where they play a local role or support our other policies. Not only will this result in a 50% or greater increase in bus patronage by 2030, it will also enhance the viability of public transport and protect its future.

York has already secured funding to deliver more efficient and reliable bus services, including £17m from central government's Bus Service Improvement Plan (BSIP) scheme, and £10.2m towards the electrification of the First Bus fleet, with ambitions to be the first fully operational all-electric depot outside London. For more information on these schemes visit: www.itravelyork.info/enhanced-partnership https://www.itravelyork.info/enhanced-partnership (this link opens in a new window).

1 To what extent to you agree or disagree with this vision?
Please select only one item
Strongly agree
Agree
Neither agree nor disagree
Disagree
Strongly disagree
On't know
I feel this way because
2 Are you aware of our Bus Service Improvement Plan work?
Please select only one item
Yes
○ No
3 Where do you prefer to get your information on bus news, including timetables?
Please select only one item
Operator apps
Google maps
Bus stop printed posters or timetables
iTravelYork website
Social media
C Local press
Somewhere else (please specify)
If you calcuted 'Somouthers also' places aposity
If you selected 'Somewhere else', please specify:

4 Where next?

The following pages contain questions about the policy ideas listed below:

- 4.1 Bus Network
- · 4.2 Bus Reliability
- 4.3 Community Transport
- · 4.4 Park & Ride
- · 4.5 Rail Strategy
- · 4.6 Railway Stations
- 4.7 Multi-mode Travel
- 4.8 Fares Policy
- 4.9 Taxi and Private Hire
- 4.10 Park & Sail

If you do not want to answer questions about any of these policy ideas you can skip ahead by selecting the relevant option below.

Please select only one item
Continue to policy ideas
Skip to Policy Focus Area 5
Return to the list of Policy Focus Areas
Skip to the 'About you' section and submit

Policy idea 4.1 Bus Network

To work with bus operators to create a connected network of bus services, accessible to as many residents and visitors as possible, and providing services at weekends and at night. We will seek funding for and set challenging targets to increase bus services and make sure that all low-income areas are supported. We will ensure that all new housing developments (of 10 or more houses) are designed with access to frequent bus services for residents as soon as possible after first occupancy. We will consider other ways of providing accessible bus services to residents, including franchising, if it is not currently possible to achieve the desired network of support.

1 What issues do you face with the bus network in York?
Please select all that apply
Not applicable; I never use buses
None; the network meets my needs
Affordability
Reliability (buses arriving on time with space available)
Accessibility (wheelchair or pram space available)
Routes servicing destinations I require
Quality of bus stops (eg, inadequate shelters, departure screens)
Other (please specify)
If you selected 'Other', please specify:

Policy idea 4.2 Bus Reliability

To use urban design and network management to increase the reliability and efficiency of bus services. We will set challenging targets for increased bus reliability. As a first step, we propose a dedicated priority route for buses (see policy focus area 6), and other sustainable transport options, across the city centre, and enforce existing regulations to manage traffic in these areas.

1 Would you use buses more often if we introduced dedicated priority routes for buses and sustainable transport?
Please select only one item
○ Yes
○ Maybe
○ No
Opon't know
I feel this way because
2 To what extent do you agree or disagree with the introduction of
dedicated priority routes for buses and sustainable transport?
Please select only one item
Strongly agree
O Agree
Neither agree nor disagree
○ Disagree
Strongly disagree
I feel this way because
licy idea 4.3 Community Transport
To work with local communities to obtain funding to develop community transport schemes such as local minibuses, dial-a-ride and car clubs and share schemes, to fill any gaps in the bus network. We will consider introducing a shuttle bus within the city centre.
1 Would you use community transport schemes, such as mini-buses and dial-a-ride?
Please select only one item
Yes, frequently
Yes, occasionally
Yes, rarely
○ No
O Don't know
I feel this way because
Theel tills way because

2 Would you use a shuttle bus to help you reach the city centre?
Please select only one item
Yes, frequently
Yes, occasionally
Yes, rarely
○ No
O Don't know
I feel this way because
Policy idea 4.4 Park & Ride
1 olloy lada 4.4 1 ark a riado
To work with Park & Ride operators to deliver an improved, viable and efficient service that will increase the use of Park & Ride buses by residents and commuters. We will develop Park & Ride sites as access hubs for local communities and villages and for buses and coaches travelling between towns. We will use all tools available, including infrastructure design, network management, route planning and car parking charges to increase use and maximise the reliability and efficiency of these services.
1 To what extent do you agree or disagree with developing the Park & Ride sites into access hubs, for use by all communities to travel on to other destinations?
Please select only one item
Ostrongly agree
○ Agree
Neither agree nor disagree
○ Disagree
Strongly disagree
I feel this way because
Theoreting way because
Policy idea 4.5 Rail Strategy
To develop a rail strategy that will guide our approach to rail investment and priorities within York, with the aim of increasing passenger numbers on rail services and identifying opportunities for improved or new routes and services.
1 What would your priorities be for rail investment in York?

Policy idea 4.6 Railway Stations

To ensure that the redesign of York railway station makes it more sustainable, better able to support wheelchair users, walking, wheeling, cycling and bus use, and reducing the need for car use. We will ensure that Poppleton and the new station at Haxby are at the centre of effective walk/wheel/cycle/bus networks.

1 What transport measures can we put in place to make it easier to arrive at, and depart from, railway stations without using a car?	
Policy idea 4.7 Multi-mode Travel	
To encourage journeys that include a range of transport options, using all opportunities to improve interchange to providing cycle parking and shelters) and work with partners to explore tickets options available across a range also work with operators to provide space for cycles, wheelchairs and mobility aids on buses and trains.	
1 Would a daily ticket, using Tap On/Tap Off style technology, across the network help you reduce your car use?	
Please select only one item	
Yes	
Maybe	
○ No	
O Don't know	
I feel this way because	

Policy idea 4.8 Fares Policy

To develop a fares policy that will apply to all road-based public transport, which encourages and rewards frequent use with tickets that are affordable for young people and low-income households.

1 Would simplifying the different types o more likely to use the bus?	f bus fares in York make you
Please select only one item	
Yes	
Maybe	
No No	
ŏ	
O Don't know	
I feel this way because	
2 Would you use the bus more if it was r	more affordable for you?
Please select only one item	,
Yes	
$\tilde{\circ}$	
No	
Maybe	
Don't know	
I feel this way because	
·	
licy idea 4.9 Taxi and Private Hire	
To work with the taxi and private hire suppliers to de	liver greater numbers of wheelchair accessible, low emission vehicles in York.
1 Would you find it helpful to have more	wheelchair accessible taxis
available in York?	
Please select only one item	
Yes	
Maybe	
No	
Not applicable	
I feel this way because	
I	

Policy idea 4.10 Park & Sail

To consider the idea of a 'Park & Sail' service on the River Ouse, for example using Rawcliffe Bar Park & Ride to offer a place to leave your car before travelling into or out of town by boat.

1 Would you use a 'Park & Sail' type service, using the river to get into the city centre?	
Please select only one item	
○ Yes	
Maybe	
○ No	
O Don't know	
I feel this way because	
End of policy focus area 4	
1 Where next?	
You have finished the questions about policy area 4. You can continue answering questions on the next policy area or choose to go somewhere else within the	
survey.	
Please select only one item	
Continue to the next Policy Focus Area	
Return to the list of Policy Focus Areas	
Skip to the 'About you' section and submit	
Policy focus area 5: Safeguarding our environment by cutting carbon, air pollution and noise Please note that we are also running a more detailed consultation on our new draft Air Quality Action Plan. If you are interested in finding out more about what we're do to address air quality and pollution in York please visit our current consultations page http://www.york.gov.uk/consultations > (this link opens in a new window).	ing
Vision	
We will encourage the take-up of electric vehicles because they have no tailpipe emissions. However, we know that simply converting existing internal combustion-engine trips to electric vehicle trips will not be enough to meet Climate Change targets, reduce congestion, or improve air quality and health sufficiently. We must achieve reductions in the absolute number of car miles travelled too.	
1 To what extent to you agree or disagree with this vision?	
Please select only one item	
Strongly agree	
Agree	
Neither agree nor disagree	
O Disagree	
Strongly disagree	
O Don't know	
I feel this way because	

Which, if any, of the following steps have you taken or plan to take that will help ease congestion and reduce air pollution in York?
Please select all that apply
Travelling by bike
Buying an e-bike or e-scooter
Hiring an e-bike or e-scooter
Switching to an electric or hybrid vehicle
Turning off your car when stationary in traffic
Taking public transport (bus, Park & Ride or rail)
Work from home
Using a car club or car sharing
Shopping more locally and ordering online for large or heavy items
Walk for more of my trips
Reducing the number of trips I make (eg, by combining several errands into one trip)
Something else (please specify)
If you selected 'Something else', please specify:
3 Where next? The following pages contain questions about the policy ideas listed below:
The following pages contain questions about the policy ideas listed below:
The following pages contain questions about the policy ideas listed below: • 5.1 Electric Vehicle Charging • 5.2 Encourage Electric Vehicles • 5.3 Bus Clean Air Zone
The following pages contain questions about the policy ideas listed below: • 5.1 Electric Vehicle Charging • 5.2 Encourage Electric Vehicles • 5.3 Bus Clean Air Zone • 5.4 Carbon Impact
The following pages contain questions about the policy ideas listed below: • 5.1 Electric Vehicle Charging • 5.2 Encourage Electric Vehicles • 5.3 Bus Clean Air Zone
The following pages contain questions about the policy ideas listed below: • 5.1 Electric Vehicle Charging • 5.2 Encourage Electric Vehicles • 5.3 Bus Clean Air Zone • 5.4 Carbon Impact • 5.5 Green Infrastructure
The following pages contain questions about the policy ideas listed below: • 5.1 Electric Vehicle Charging • 5.2 Encourage Electric Vehicles • 5.3 Bus Clean Air Zone • 5.4 Carbon Impact • 5.5 Green Infrastructure • 5.6 Council Vehicle Fleet
The following pages contain questions about the policy ideas listed below: 5.1 Electric Vehicle Charging 5.2 Encourage Electric Vehicles 5.3 Bus Clean Air Zone 5.4 Carbon Impact 5.5 Green Infrastructure 5.6 Council Vehicle Fleet 5.7 Environment
The following pages contain questions about the policy ideas listed below: • 5.1 Electric Vehicle Charging • 5.2 Encourage Electric Vehicles • 5.3 Bus Clean Air Zone • 5.4 Carbon Impact • 5.5 Green Infrastructure • 5.6 Council Vehicle Fleet • 5.7 Environment • 5.8 Tourism
The following pages contain questions about the policy ideas listed below: • 5.1 Electric Vehicle Charging • 5.2 Encourage Electric Vehicles • 5.3 Bus Clean Air Zone • 5.4 Carbon Impact • 5.5 Green Infrastructure • 5.6 Council Vehicle Fleet • 5.7 Environment • 5.8 Tourism If you do not want to answer questions about any of these policy ideas you can skip ahead by selecting the relevant option below.
The following pages contain questions about the policy ideas listed below: • 5.1 Electric Vehicle Charging • 5.2 Encourage Electric Vehicles • 5.3 Bus Clean Air Zone • 5.4 Carbon Impact • 5.5 Green Infrastructure • 5.6 Council Vehicle Fleet • 5.7 Environment • 5.8 Tourism If you do not want to answer questions about any of these policy ideas you can skip ahead by selecting the relevant option below. Please select only one item
The following pages contain questions about the policy ideas listed below: • 5.1 Electric Vehicle Charging • 5.2 Encourage Electric Vehicles • 5.3 Bus Clean Air Zone • 5.4 Carbon Impact • 5.5 Green Infrastructure • 5.6 Council Vehicle Fleet • 5.7 Environment • 5.8 Tourism If you do not want to answer questions about any of these policy ideas you can skip ahead by selecting the relevant option below. Please select only one item Continue to policy ideas
The following pages contain questions about the policy ideas listed below: 5.1 Electric Vehicle Charging 5.2 Encourage Electric Vehicles 5.3 Bus Clean Air Zone 5.4 Carbon Impact 5.5 Green Infrastructure 5.6 Council Vehicle Fleet 5.7 Environment 5.8 Tourism If you do not want to answer questions about any of these policy ideas you can skip ahead by selecting the relevant option below. Please select only one item Continue to policy ideas Skip to Policy Focus Area 6

Policy idea 5.1 Electric Vehicle Charging

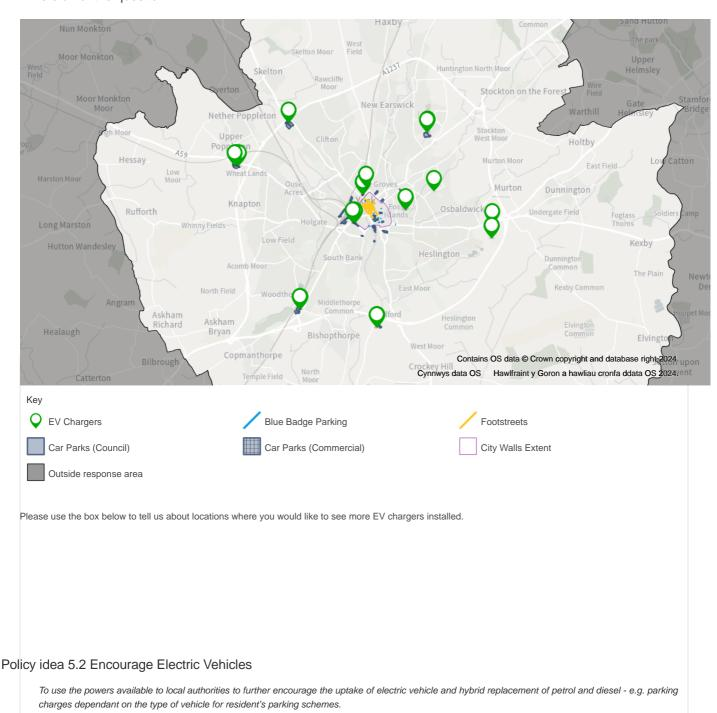
To continue to expand public electric vehicle (EV) charging points, working with the private sector, developers and others, to keep pace with the demand for public charging, by commuters, visitors and residents without access to residential off-street charging. This will continue the work of our existing EV Charging Strategy https://www.york.gov.uk/EVChargingStrategy (this link opens in a new window).

1 To what extent do you agree or disagree with expanding public electric vehicle charging facilities?
Please select only one item
O Strongly agree
Agree
Neither agree nor disagree
O Disagree
Ostrongly disagree
O Don't know
I feel this way because

Policy idea 5.1 Electric Vehicle Charging (Locations)

To continue to expand public electric vehicle (EV) charging points, working with the private sector, developers and others, to keep pace with the demand for public charging, by commuters, visitors and residents without access to residential off-street charging. This will continue the work of our existing EV Charging Strategy https://www.york.gov.uk/EVChargingStrategy (this link opens in a new window).

1 Please tell us about locations where you would like to see more EV chargers installed. You can do this either on the map or using the text version of the question.



•	1 To what extent do you agree or disagree with encouraging more	Э
	people to use electric vehicles?	

Please select only one item

Strongly agree

Agree

Neither agree nor disagree

Disagree

Strongly disagree

I feel this way because

2 What do you think would encourage more people to use an electric or hybrid vehicle?

Please select all that apply

Different parking charges

Reduced charging fees

Preferential parking locations

Electric vehicle car clubs

Something else (please specify)

If you selected 'Something else', please specify:

Policy idea 5.3 Bus Clean Air Zone

To review the current **Bus Clean Air Zone** https://www.york.gov.uk/BusCleanAirZone (this link opens in a new window) (e.g. to make sure it covers large and heavy commercial vehicles) if required to meet air quality targets. We will consider taking action in locations where traffic emissions are a significant cause of poor air quality and noise.

1 To what extent do you agree or disagree with including larger and heavy vehicles in the current Bus Clean Air Zone?

Please select only one item

Strongly agree

Agree

Neither agree nor disagree

Disagree

Strongly disagree

Don't know

I feel this way because

Policy idea 5.3 Bus Clean Air Zone

To review the current **Bus Clean Air Zone** https://www.york.gov.uk/BusCleanAirZone (this link opens in a new window) (e.g. to make sure it covers large and heavy commercial vehicles) if required to meet air quality targets. We will consider taking action in locations where traffic emissions are a significant cause of poor air quality and noise.

1 Please tell us where you experience issues caused by traffic emissions and traffic noise. You can do this either on the map or using the text version of the question.



Please use the box below to tell us about where you experience issues caused by traffic emissions and traffic noise.

Policy idea 5.4 Carbon Impact

To take carbon impact and necessary travel demand into account when planning infrastructure projects and consider how this will affect York's net zero carbon goal.

1 To what extent do you agree or disagree with York taking all carbon impacts into account when planning infrastructure projects?

Please	select	only	one	item
--------	--------	------	-----	------

Strongly agree

Agree

Neither agree nor disagree

Disagree

Strongly disagree

I feel this way because

Policy idea 5.5 Green Infrastructure

To support the development of green infrastructure on York's transport routes, with the aim of meeting national and local biodiversity targets for protecting and promoting local wildlife and plants.

1 To what extent do you agree or disagree with developing a green infrastructure network?

Please select only one item

Strongly agree

Agree

Neither agree nor disagree

Disagree

Strongly disagree

Don't know

I feel this way because

Policy idea 5.6 Council Vehicle Fleet

To continue changing the council's vehicle fleet to electric vehicles where practical and suitable vehicles are available.

1 To what extent do you agree or disagree with the council converting its own fleet to electric vehicles, where possible?

Please select only one item
Strongly agree
Agree
Neither agree nor disagree
Disagree

Don't know

I feel this way because

Strongly disagree

Policy idea 5.7 Environment

To consider how transport infrastructure in York, especially new projects, can be used to support the environment – for example through sustainable drainage, or actions to reduce heat increase in urban areas.

1 To what extent do you agree or disagree with ensuring new developments and infrastructure support the local environment?

Please select only one item

Strongly agree

Agree

Neither agree nor disagree

Disagree

Strongly disagree

Don't know

I feel this way because

Policy idea 5.8 Tourism

To work with York's tourism and visitor sector to maximise sustainable transport use by visitors – both for reaching York and travelling around the city on arrival.

1 To what extent do you agree or disagree with encouraging visitors to arrive in and travel around York using sustainable travel?

Please	select	only	one	item
--------	--------	------	-----	------

Strongly agree

Agree

Neither agree nor disagree

Disagree

Strongly disagree

Don't know

I feel this way because

End of policy focus area 5

1 Where next?

You have finished the questions about policy area 5. You can continue answering questions on the next policy area or choose to go somewhere else within the survey.

Please select only one item

Continue to the next Policy Focus Area

Return to the list of Policy Focus Areas

Skip to the 'About you' section and submit

Policy focus area 6: Manage the road network for Movement and Place

Vision

We will develop a Movement and Place Plan which reallocates road-space to create safe and connected networks for wheelchair users, walking, wheeling, cycling, public transport, cars and freight for residents, businesses and visitors alike - helping deliver York's economic and environmental strategies and draft Local Plan https://www.york.gov.uk/CurrentLocalPlan (this link opens in a new window) by making walking, wheeling and cycling more attractive and buses more reliable.

The Movement and Place Plan will also identify how best to balance the needs of streets as travel corridors and as places where people live, shop, go to school and enjoy their leisure. It will facilitate all kinds of journey including trips to and from outside of the city and will recognise York's place in the wider region.

A key to the Movement and Place Plan will be using York's new traffic models to minimise congestion, along with new ways to manage and construct highways to minimise their environmental impacts and work with partners to deliver any required interventions and schemes.

To what extent do you agi	ree or disagree with	this vision?
---------------------------	----------------------	--------------

Please select only one item

Strongly agree

Agree

Neither agree nor disagree

Disagree

Strongly disagree

Don't know

I feel this way because

2 To what extent do you agree or disagree with developing a Movement and Place Plan?

Please select only one item

Strongly agree

Agree

Neither agree nor disagree

Disagree

Strongly disagree

Don't know

I feel this way because

3 Where next?

The following pages contain questions about the policy ideas listed below:

- 6.1 Movement and Place Plan
- 6.2 Movement and Place Opportunities
- 6.3 Reduce Congestion
- 6.4 Safer Travel
- 6.5 Transport Hierarchy
- 6.6 'Decide and Provide' Approach
- 6.7 New Technology

If you do not want to answer questions about any of these policy ideas you can skip ahead by selecting the relevant option below.

Please select only one item

Continue to policy ideas

Skip to Policy Focus Area 7

Return to the list of Policy Focus Areas

Skip to the 'About you' section and submit

Policy idea 6.1 Movement and Place Plan

To develop a Movement and Place Plan for York which identifies how best to balance demands on streets, which need to offer space as a way to travel and as places where people live, shop and play. We will include a clear plan for each mode of transport (such as private vehicles, freight vehicles, public transport, emergency services, cycling, walking, etc.). As part of this Plan, we will carefully consider the future of the inner ring road.

1 Do you think we should introduce a specific network plan for each mode of transport on the road?

Plea	se select only one item	
	Yes	
	No	
	Don't know	
l fe	el this way because	

2 To what extent do you agree or disagree that the inner ring road is fit for purpose?

The inner ring road includes the following roads (clockwise from York station): Queen Street, Station Road, Lendal Bridge, Museum Street, St Leonard's Place, Gillygate, Lord Mayor's Walk, Monkgate, Foss Bank, Jewbury, St Maurice's Road, Foss Islands Road, Barbican Road, Paragon Street, Fawcett Street, Fishergate, Tower Street, Skeldergate Bridge, Bishopgate Street and Nunnery Lane.

Please select only one item

Strongly agree

Agree

Neither agree nor disagree

Disagree

Strongly disagree

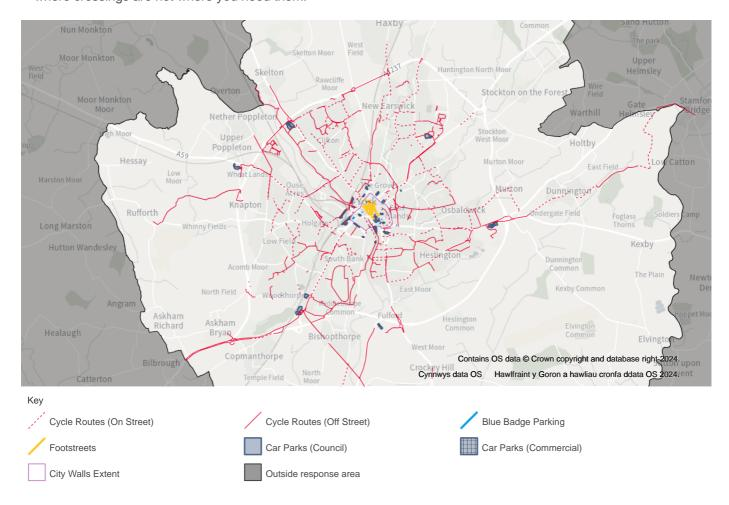
Don't know

I feel this way because

Policy idea 6.2 Movement and Place Opportunities

Identify the locations where a Movement and Place Plan could create opportunities such as the planned improvement of the A1237 outer ring road, providing potential for a different approach to traffic in central York. In addition, we would look at where movement and place are most seriously in conflict, such as Gillygate, and design schemes to take early action which are consistent with the Movement and Place Plan.

1 Please tell us about areas, both in the city and surrounding villages, where traffic affects how easily you can move around safely. For example, areas of pollution; where vehicles may travel faster; areas where crossings are not where you need them.



Please use the box below to tell us about areas, both in the city and surrounding villages, where traffic affects how easily you can move around safely. For example, areas of pollution; where vehicles may travel faster; areas where crossings are not where you need them

Policy idea 6.3 Reduce Congestion

To meet the council's statutory duty to avoid, eliminate and reduce road congestion. We will also commit to tackling air pollution, maintaining accessibility for disabled transport users, and promoting and prioritising the use of walking, wheeling, cycling and public transport.

1 To what extent do you agree or disagree that the council should use network management tools to take a greater role in managing the following areas?

	Strongly agree	Agree	Neither agree nor disagree	Disagree	Strongly disagree	Don't know / Not applicable
Air pollution Please select only one item						
Accessibility Please select only one item						
Prioritising walking Please select only one item						
Prioritising cycling Please select only one item						
Prioritising wheelchairs and mobility aids Please select only one item						
Public transport Please select only one item						
I feel this way because						

Policy idea 6.4 Safer Travel

To make travel safer for wheelchair users, pedestrians, wheelers and cyclists, putting in place 20mph as the default speed limit for all roads through residential areas (including new developments), near schools, in villages and at shopping areas and parks.

1 Do you support the introduction of a 20mph default speed limit through residential areas, near schools, in villages and at retail areas and parks to make the area safer for road users?

Please select only one item

Yes

No

Don't know

I feel this way because

Policy idea 6.5 Transport Hierarchy

To maintain our highways (including wheelchair use, walking, wheeling and cycling routes) to ensure they meet the priorities outlined in York's transport hierarchy. Our overall aim is to manage risk to all users, minimise disruption and delay, and increase the reliability of the network.

1 To what extent do you agree or disagree that we are currently maintaining our highways while minimising disruption and delays?

Please	select	only	one	item	

Strongly agree

Agree

Neither agree nor disagree

Disagree

Strongly disagree

Don't know

I feel this way because

Policy idea 6.6 'Decide and Provide' Approach

Take a 'Decide and Provide' approach to infrastructure improvement schemes, which is based on designing roads for a preferred future. We will look at the travel needs the proposed changes will generate and put together a development plan to achieve this. We will only consider road capacity schemes if they reduce pressure from sensitive parts of the transport network, or after all other options have been explored. We will work with developers to obtain funding to create sustainable travel networks to and from new developments, as outlined in the draft Local Plan https://www.york.gov.uk/LocalPlan (this link opens in a new window).

1 To what extent do you agree or disagree that we should adopt the 'Decide and Provide' approach when designing transport infrastructure and road improvement schemes?

Please select only one item

Strongly agree

Agree

Neither agree nor disagree

Disagree

Strongly disagree

Don't know

I feel this way because

Policy idea 6.7 New Technology

To futureproof our transport network to account for new technologies such as self-driving vehicles and drones.

1 Please tell us what you think we can do to safely manage the introduction of new technologies, such as self-driving vehicles and unmanned drones, into York's transport network?

End of policy focus area 6

1 Where next?

You have finished the questions about policy area 6. You can continue answering questions on the next policy area or choose to go somewhere else within the survey.

Please select only one item

Continue to the next Policy Focus Area

Return to the list of Policy Focus Areas

Skip to the 'About you' section and submit

Policy focus area 7: Reduce car dependency

Vision

We will provide safe and comprehensive networks so that alternatives to the car are the obvious choice for a growing proportion of transport users, whilst enabling those who have to use motorised vehicles to get about more easily. We will manage parking to provide access for shops and business, while discouraging car use for journeys which could be made by sustainable modes.

New developments will be planned so that active travel and public transport are the obvious choice. We will also promote behavioural change by supporting people as they switch travel modes, for example, through travel planning. Together these changes will reduce the number of miles travelled on York's roads by at least 20% by 2030.

1 To what extent do you agree or disagree with this vision?

Please select only one item

Strongly agree

Agree

Neither agree nor disagree

Disagree

Strongly disagree

Don't know

I feel this way because

2 How effective would these public transport measures be in encouraging you to travel more sustainably?

	Extremely effective	Very effective	Quite effective	Not very effective	Not effective at all	Don't know / Not applicable
More reliable bus service Please select only one item						
More frequent bus services Please select only one item						
More extensive bus network Please select only one item						
Better quality or electric buses Please select only one item						
Communications promoting bus safety Please select only one item						
Cheaper bus fares Please select only one item						
Loans to purchase a bus pass Please select only one item						
Flexible multi-bus service ticketing Please select only one item						

3 How effective would these traffic measures be in encouraging you to travel more sustainably?

	Very effective	Quite effective	Somewhat effective	Not very effective	Not effective at all	Don't know / Not applicable
Car sharing scheme Please select only one item						
More electric vehicle charging points Please select only one item						
Increased resident parking zones Please select only one item						
Further rollout of 20mph speed restrictions in residential areas Please select only one item						
Additional Low Traffic Neighbourhood schemes Please select only one item						

4 How effective would these active travel measures be in encouraging you to travel more sustainably?

	Extremely effective	Very effective	Somewhat effective	Not very effective	Not effective at all	Don't know / Not applicable
Loans to purchase bikes or e-bikes Please select only one item						
Access to e-scooters Please select only one item						
More secure cycle storage Please select only one item						
Dedicated cycle routes Please select only one item						
Maintenance of cycle routes Please select only one item						
Well-lit cycle routes Please select only one item						
Safer cycling routes Please select only one item						

5 How effective would these walking measures be in encouraging you to travel more sustainably?

	Extremely effective	Very effective	Somewhat effective	Not very effective	Not effective at all	Don't know / Not applicable
Safer crossing points on walking routes Please select only one item						
Easier crossing points on walking routes Please select only one item						
Well lit walking routes at night Please select only one item						
Dedicated walking routes away from busy roads Please select only one item						

6 How effective would these travel reduction measures be in encouraging you to travel more sustainably?

Extremely Very effective Somewhat Not very effective Not effective at Don't know / Not effective effective all applicable Better broadband Please select only one item Better space for working from home Please select only one item Better space for working near home (eg, shared offices near where I live) Please select only one item More flexibility from employers to work from home Please select only one item A better range of shops and services near to where I live Please select only one item

7 Where next?

The following pages contain questions about the policy ideas listed below:

- 7.1 School and Work
- 7.2 Businesses
- 7.3 Campaigns
- 7.4 Travel Schemes
- 7.5 Car Parking Strategy
- 7.6 Residents' Parking Scheme
- 7.7 Car Parking in Private Ownership
- 7.8 Car Parking in New Developments
- 7.9 Information to Help Plan Your Journey

If you do not want to answer questions about any of these policy ideas you can skip ahead by selecting the relevant option below.

Please select only one item

Continue to policy ideas

Skip to Policy Focus Area 8

Return to the list of Policy Focus Areas

Skip to the 'About you' section and submit

Policy idea 7.1 School and Work

To encourage walking, wheeling and cycling to school and work where possible, by working with schools, developers and employers to help create travel plans, improve signage, and look at ideas aimed at encouraging active travel. We will develop case studies to show how many people can easily live less car dependent lives – often reducing their expenditure on transport and being more active in the process.

1 To what extent do you agree or disagree that we should encourage more walking and cycling to schools?
Please select only one item

									,				
		S	ŝt	ro	o	า	C	ılν	' a	aa	re	е	

Agree

Neither agree nor disagree

Disagree

Strongly disagree

Don't know

I feel this way because

Policy idea 7.2 Businesses

To encourage businesses and organisations operating within the city to travel more sustainably (for example, introduce staff or school travel plans, sustainable transport options to business parks, cycle lockers for businesses). We will work with developers and businesses to create and implement effective travel plans.

1 Would support from your employer (or organisation that you volunteer with) help you make the change to travelling more sustainably?

Please select only one item

I already travel sustainably

Yes

No

Maybe

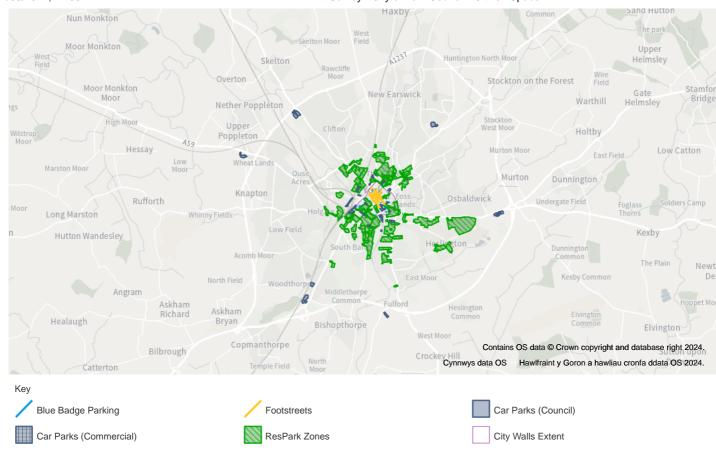
Don't know

I feel this way because

Policy idea 7.3 Campaigns

To develop a wider set of campaigns such as car-free days to encourage people to consider alternatives to the car.

1 Would you support more campaign work to encourage people to use alternatives to their car?	
Please select only one item	
Yes	
No	
Maybe	
Don't know	
If yes, what kind of campaign and for who?	
Policy idea 7.4 Travel Schemes	
To promote travel schemes that reduce the need for car ownership. We aim to have a car-share scheme or car club available in an new developments, with an ambition for most residents to have a car-share/club car available within 500m of where they live.	nd around York and in
1 To what extent do you agree or disagree that we should promote carshare and aim to have a car club within 500m of where people live? Please select only one item Strongly agree Agree Neither agree nor disagree Disagree Strongly disagree Don't know I feel this way because	
Policy ideas 7.5, 7.6 and 7.7 Car Parking Strategy and Residents' Parking The next three policy ideas relate to York's car parks, car parking strategy and residents' parking scheme. The map below is included to procar parking provision in the city to add context to the policy questions on the following pages. There is no question on this page.	ovide information about existing



Policy idea 7.5 Car Parking Strategy

To develop a car parking strategy to cover all **council managed parking** https://www.york.gov.uk/CarParks (this link opens in a new window) within 400m of the city centre, which looks at parking needs, and sets parking charges which will make it more attractive to use Park & Ride or the bus, or to walk, wheel or cycle instead. We will set council managed car park supply to satisfy requirements for essential journeys to the city centre, and take steps to enhance the quality of that parking provision.

1 To what extent do you agree or disagree with developing a car parking strategy which offers space for essential journeys, while making Park & Ride, walking and cycling more attractive?

Please select only one item

Strongly agree

Agree

Neither agree nor disagree

Disagree

Strongly disagree

Don't know

I feel this way because

Policy idea 7.6 Residents' Parking Scheme

We will keep reviewing our Residents' Parking Scheme https://www.york.gov.uk/ResPark (this link opens in a new window) to ensure it delivers our policy and works to the benefit of all residents. Residents parking schemes allow you to park in your community, and they could be extended to cover all areas of the city, with an aim to reduce non-residents using residential streets for long-stay parking. On-street car parking may need to be moved to create space for bus and cycle facilities (in line with the council's adopted hierarchy of road users see Policy Idea 2.1). Where this results in a dedicated disabled bay needing to be moved the council will provide an alternative car parking space within 150m (or preferably less) of their home, with an accessible route between the resident's home and the disabled car parking bay. We also will work with blue badge holders to do the same where possible.

1 To what extent do you agree or disagree with extending residents' parking zones to include areas not currently covered?

rieas	56 561	eci o	iliy	one	пен
	Stro	ngl	, a	gre	е

Agree

Neither agree nor disagree

Disagree

Strongly disagree

Don't know

I feel this way because

Policy idea 7.7 Car Parking in Private Ownership

To review the parking spaces in private ownership within 400m of the city centre, and engage with owners to encourage safe, accessible patterns of use that meet the aims of Policy idea 7.5, as well as the wider aims of the transport strategy.

1 How can private car parks be managed to help reduce congestion and the impact of cars in the city centre?

Policy idea 7.8 Car Parking in New Developments

To adopt standards for maximum levels of parking provided in new property developments which meet the objectives of this Local Transport Strategy and the draft Local Plan https://www.york.gov.uk/LocalPlan (this link opens in a new window). We will also encourage developers to reduce parking provision to below these maximum standards when considering planning applications.

1 To what extent do you agree or disagree with adopting revised standards of parking provision within new developments, working with developers to reduce the impact of private cars on our roads?

	developers to reduce the impact of private cars on our roads:
	Please select only one item
	Strongly agree
	Agree
	Neither agree nor disagree
	Disagree
	Strongly disagree
	Don't know
	I feel this way because
Po	licy idea 7.9 Information to Help Plan Your Journey
	To share sustainable transport options and developing travel plans.
	1 Please tell us where you find out about travel options at the moment?
	Please select all that apply
	Online
	Print
	Арр
	Stations
	Bus stops
	Other
	If you selected 'Other', please specify:
Er	d of policy focus area 7
	1 Where next?
	You have finished the questions about policy area 7. You can continue answering questions on the next policy area or choose to go somewhere else within the
	survey.
	Please select only one item
	Continue to the next Policy Focus Area
	Return to the list of Policy Focus Areas
	Skip to the 'About you' section and submit

Policy focus area 8: Improving freight and logistics

Vision

So that York's businesses have efficient access for their supplies, goods and services, while at the same time reducing the impact of heavy lorries and light goods vehicles on carbon emissions, air pollution, safety and damage to heritage.

P

We will work with the incoming mayor of the York and North Yorkshire Combined Authority to create and put in place a freight and logistics strategy that works towards net-zero emissions, as well as improving air quality; safe movement; working in partnership; protecting assets and buildings, and effective freight management and movement. Within the strategy we will develop and implement different plans for long distance, local and last-mile journeys.

1/03/2024, 12:35	Print Survey - City of York Council - Citizen Space
	disagree with developing a strategy to eight needs, while reducing negative
Please select only one item	
Strongly agree	
Agree	
Neither agree nor disagree	
Disagree	
Strongly disagree	
Don't know	
I feel this way because	
Policy idea 8.2 Delivery in Footstreets	S
items being delivered and delivered into the	ravelling in to the footstreets area, we will look at providing facilities on the edge of our footstreets area where a footstreets area by smaller vehicles (for example cargo bikes). We will work with businesses to understand the ithin the city centre. We will also promote and support the use of cargo bikes.
To what extent do you agree or supporting the use of cargo bike	disagree with promoting and es across York?
Please select only one item	
Strongly agree	
Agree	
Neither agree nor disagree	
Disagree	
Strongly disagree	
Don't know	
I feel this way because	
2 If you work in, or take deliveries	in, the foostreets area, please tell us
about your experiences.	

Policy idea 8.3 Freight Access

We will work with businesses to understand the impact of creating a road network that limits freight vehicles of over 7.5 tonnes accessing the city centre, which also allows access to all key destinations, including facilities for onloading and offloading vehicles, but avoids overuse of narrower inner-city streets and residential roads. Ensure that this network meets the needs of these vehicles.

1 To what extent do you agree or disagree do you agree with the development of a road network for vehicles over 7.5 tonnes which allows for access to key destinations but takes these vehicles away from narrow and residential roads?

Please select only one item

Strongly agree

Agree

Neither agree nor disagree

Disagree

Strongly disagree

Don't know

I feel this way because

End of policy focus area 8

1 Where next?

You have finished the questions about policy area 8. You can continue answering questions on the next policy area or choose to go somewhere else within the survey.

Please select only one item

Continue to the next Policy Focus Area

Return to the list of Policy Focus Areas

Skip to the 'About you' section and submit

Policy Focus Area 9: Effective maintenance and enforcement and management of streetworks Vision

So that the condition of York's transport networks enables the transition to greater use of sustainable transport. Enforcement of traffic rules and effective management of streetworks will be a key tool in achieving our stated objectives.

1 To what extent do you agree or disagree with this vision?

Please select only one item

Strongly agree

Agree

Neither agree nor disagree

Disagree

Strongly disagree

Don't know

I feel this way because

2 Do you agree that effective maintenance of the network, and enforcement of traffic rules, will contribute to delivering our sustainable travel ambitions?

Please select only one item

Strongly agree

Agree

Neither agree nor disagree

Disagree

Strongly disagree

I feel this way because

3 Where next?

The following pages contain questions about the policy ideas listed below:

9.1 Pavement Maintenance

9.2 Traffic Enforcement

If you do not want to answer questions about any of these policy ideas you can skip ahead by selecting the relevant option below.

Please select only one item

Continue to policy ideas

Skip to Policy Focus Area 10

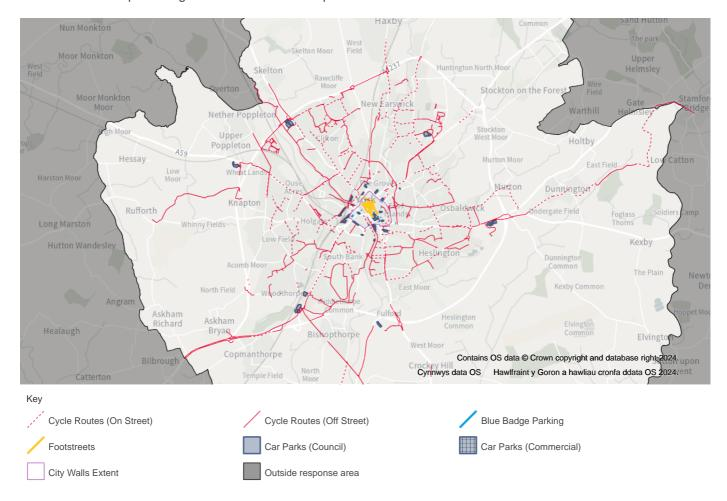
Return to the list of Policy Focus Areas

Skip to the 'About you' section and submit

Policy idea 9.1 Pavement Maintenance

We will work with the incoming mayor of the York and North Yorkshire Combined Authority https://www.york.gov.uk/devolution (this link opens in a new window) to improve and maintain pavements, cycleways and the margins of roads used by many cyclists.

1 Please tell us about any areas in York where you would like to see improvements made to pavements and cycleways. You can do this either on the map or using the text version of the question.

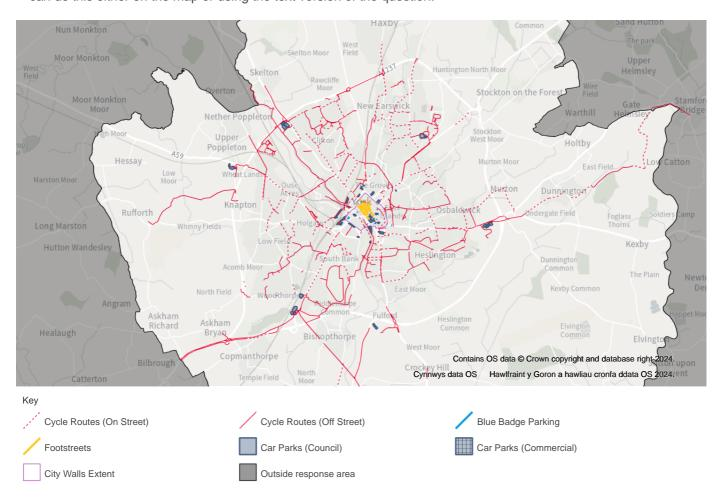


Please use the box below to tell us about any areas in York where you would like to see improvements made to pavements and cycleways.

Policy idea 9.2 Traffic Enforcement

We will carefully consider where better enforcement of traffic offences could improve traffic management in York.

1 Please tell us where you currently experience problems caused by traffic not abiding by the rules (for example parking on double yellow lines, at box junctions, through bus-only roads, red light jumping). You can do this either on the map or using the text version of the question.



Please use the box below to tell us about where you currently experience problems caused by traffic not abiding by the rules (for example parking on double yellow lines, at box junctions, through bus-only roads, red light jumping).

End of policy focus area 9

1 Where next?

You have finished the questions about policy area 9. You can continue answering questions on the next policy area or choose to go somewhere else within the survey.

Please select only one item

Continue to the next Policy Focus Area

Return to the list of Policy Focus Areas

Skip to the 'About you' section and submit

Policy Focus Area 10: Monitoring the transport network and financing the changes Vision

So that the effectiveness of our policies can be monitored, and funding attracted to deliver York's new transport strategy as effectively as possible.

1 To what extent do you agree or disagree with this vision?	
Please select only one item	
Strongly agree	
Agree	
Neither agree nor disagree	
Disagree	
Strongly disagree	
Don't know	
I feel this way because	
2 Measuring and monitoring travel in York will enable us to understand if our policies are successful. Would you be willing to join a transport focus group and tell us about your travel experiences every year?	
Please select only one item	
Yes	
No	
If Yes, please could you provide a contact name	
If Yes, please could you provide an address	
If Yes, please could you provide an email address	
3 Where next?	
The following page contains questions about the policy idea listed below:	
10.1 Work with the Mayor	
If you do not want to answer questions about this policy idea you can skip ahead by selecting the relevant option below.	
Please select only one item	
Continue to policy idea	
Return to the list of Policy Focus Areas	
Skip to the 'About you' section and submit	
olicy idea 10.1 Work with the Mayor	
We will work with the incoming mayor of York and North Yorkshire https://www.york.gov.uk/devolution (this link opens in a funding to deliver our vision of a transport system in York. We will work with the mayor to develop a monitoring and appraisal sys of our transport policies, and have a list of schemes for consideration by the Combined Authority and DfT for funding.	

1 Many of the changes we need to make will require significant sums of money. We will have to choose which schemes to prioritise based on cost-effectiveness and maximum benefit. Which type of transport schemes would you like to see prioritised?

Please select all that apply

Schemes that improve reliability of buses

Schemes that make cycling safer

Schemes that improve accessibility

Schemes that ease traffic congestion

Something else

If you selected 'Something else', please specify:

End of policy focus area 10

1 Where next?

You have finished the questions about policy area 10. You can continue to the 'About you' section or choose to go somewhere else within the survey.

Please select only one item

Return to the list of Policy Focus Areas

Continue to the 'About you' section and submit

About you

1 Your age: (please select the appropriate range)

Please select only one item

Prefer not to say

Under 16

16 to 24

25 to 39

40 to 55

56 to 59

60 to 64

65+

2 Your gender:

Please select only one item

Prefer not to say

Male

Female

Non-binary/Gender variant

3	Is the gender you identify with the same as your sex registered at
	birth?

Please select only one item

Prefer not to say

Yes

No

4 What is your ethnic group?

Please select only one item

Prefer not to say

White - English/Welsh/Scottish/Northern Irish/British

White - Irish

White - Gypsy or Irish Traveller

White - Roma

Any other White background

Mixed - White and Black Caribbean

Mixed - White and Black African

Mixed - White and Asian

Any other Mixed/multiple ethnic background

Asian - Indian

Asian - Pakistani

Asian - Bangladeshi

Asian - Chinese

Any other Asian background

Black - African

Black - Caribbean

Any other Black/Black British/African/Caribbean background

Other - Arab

Any other ethnic background

5 Do you have any physical or mental health conditions or illnesses lasting or expected to last 12 months or more?

Please select only one item

Prefer not to say

Yes

No

6 If you answered "Yes" above, do any of your conditions or illnesses reduce your ability to carry out day-to-day activities?

Please select only one item

A lot

A little

Not at all

7	What	is	your	religion	or	belief?	
---	------	----	------	----------	----	---------	--

ease select only one Item		
	Prefer not to say	
	Buddhist	
	Christian	
	Hindu	
	Jewish	
	Muslim	
	Sikh	
	No religion	
	-	

8 Which of the following best describes your sexual orientation?

Please select only one item

Prefer not to say

Bisexual

Gay or Lesbian

Heterosexual/straight

Other

Other

9 Do you look after, or give any help or support to, anyone because they have long-term physical or mental health conditions or illnesses, or problems related to old age? (Excluding anything which is part of paid employment)

Please select only one item

Prefer not to say

Yes

No